

## **Route Log and Progress Chart**

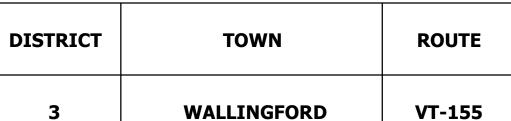
High Crash Locations (HCL's)

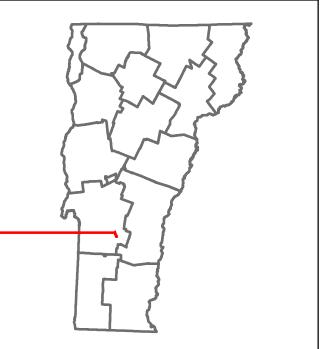
1 - 100 (1 - 10) 301 - 400 (31 - 40)

Sections (& Intersections) HCL No. 201 - 300 (21 - 30)

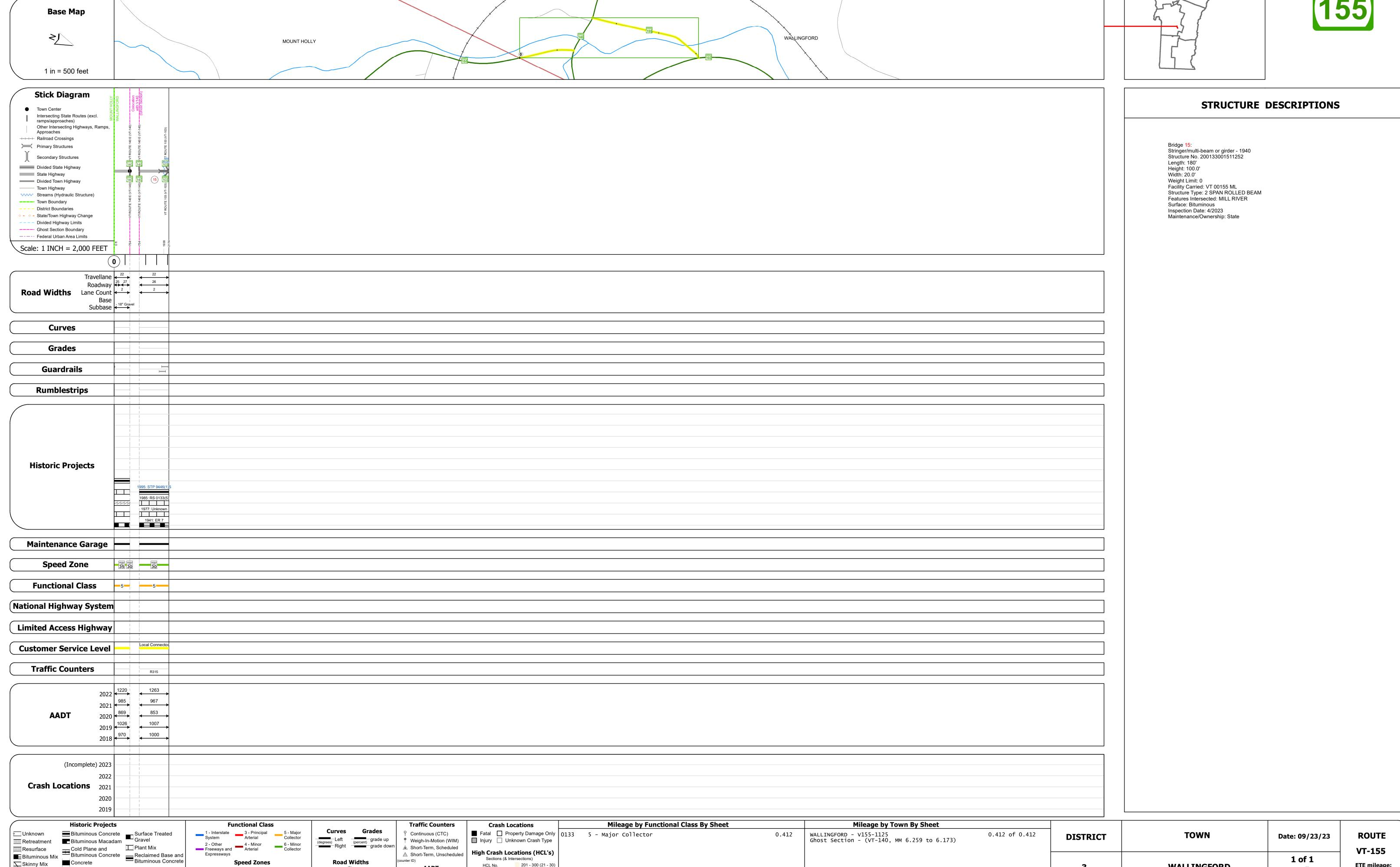
△ Short-Term, Unscheduled

**DRAFT** Please Note: Errors and Omissions May Exist. Contact the VTrans Mapping Section with questions or concerns.









Page Total Mileage: 0.412 mi

Skinny Mix Concrete

Bituminous Seal Gravel

1 of 1

TWN mileage:

0.0 to 0.412