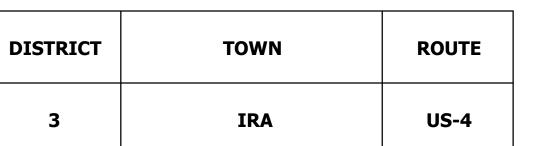
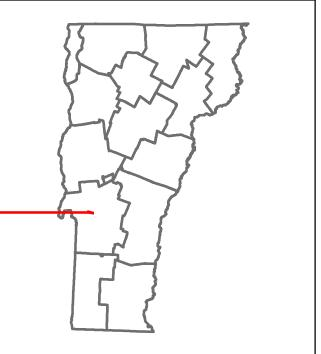


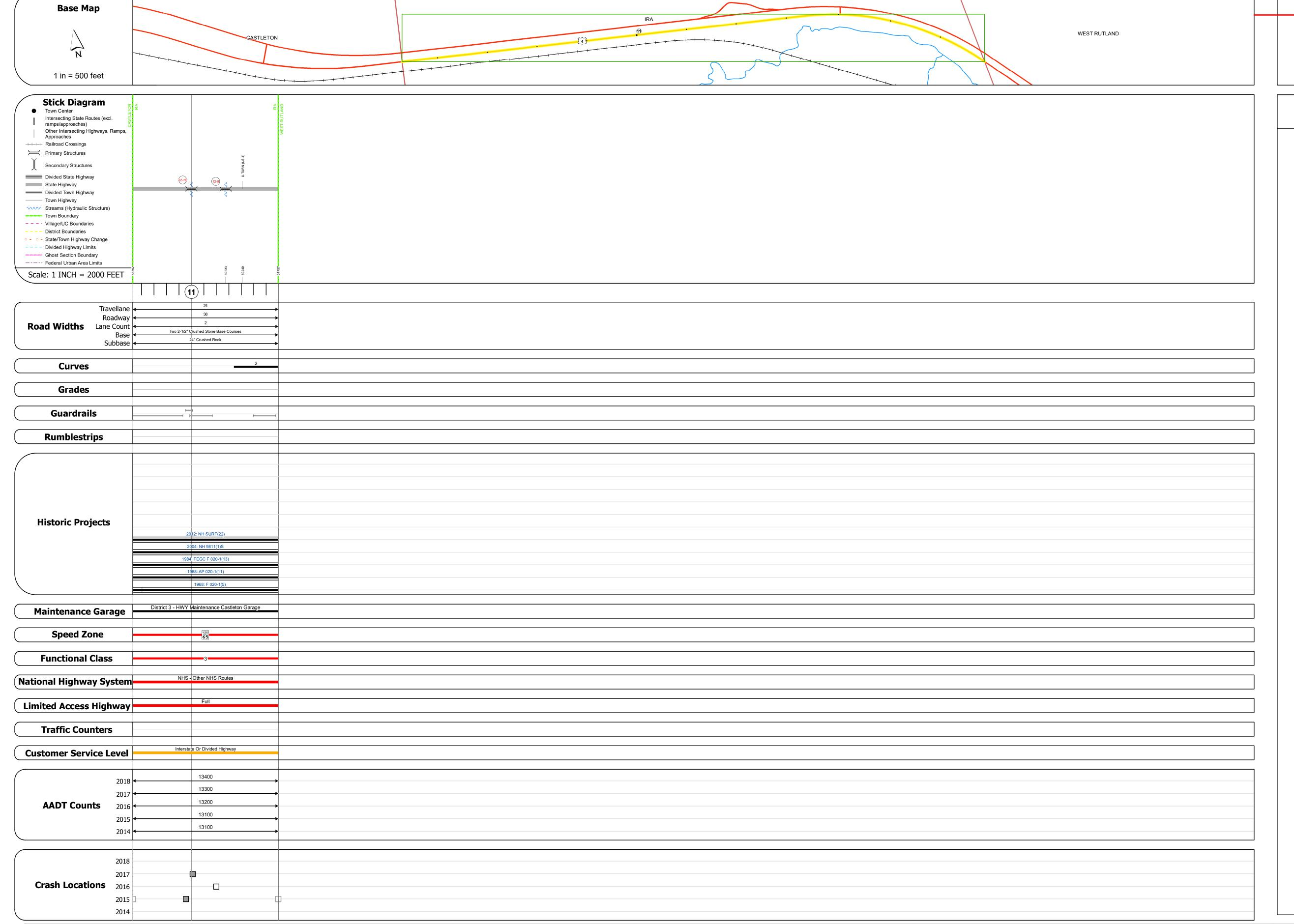
Route Log and Progress Chart

DRAFT Please Note: Errors and Omissions May Exist. Contact the VTrans Mapping Section with questions or concerns.









Crash Locations

■ Injury □ Unknown Crash Type

High Crash Locations (HCL's)

1 - 100 301 - 400

Traffic Counters

■ Fatal □ Property Damage Only 020-1 3 - Other Principal Arterial

Mileage by Functional Class By Sheet

Mileage by Town By Sheet

1.168 of 1.168

Page Total Mileage: 1.168 mi

DISTRICT

1.168 | IRA - U004-1109

Page Total Mileage: 1.168 mi

Culvert 12-7E: Culvert - 1968 Structure No. 300020127E11091 Length: 6' Under Clearance: 6.0' Facility Carried: US4 Structure Type: ACCGMPP Features Intersected: BROOK Maintenance: State Culvert 12-8: Culvert - 1968

Structure No. 30002012-811091 Length: 6' Under Clearance: 4.0' Facility Carried: US4 Structure Type: ACCGMPPA Features Intersected: BROOK Maintenance: State

TOWN ROUTE Date: 08/08/19 1 of 1 IRA ETE mileage: TWN mileage: 10.529 to 11.697 10.529 to 11.697

1 - Interstate
System
2 - Other
Freeways and
3 - Principal
Arterial
4 - Minor
Arterial

Historic Projects

Skinny Mix Concrete

ःः Bituminous Seal **L** Gravel

Retreatment
Resurface
Bituminous Macadam
Cold Plane and
Bituminous Concrete
Bituminous Concrete
Cold Plane and
Bituminous Concrete
Concrete

■ Bituminous Concrete
■ Bituminous Macadam

Surface Treated
Gravel