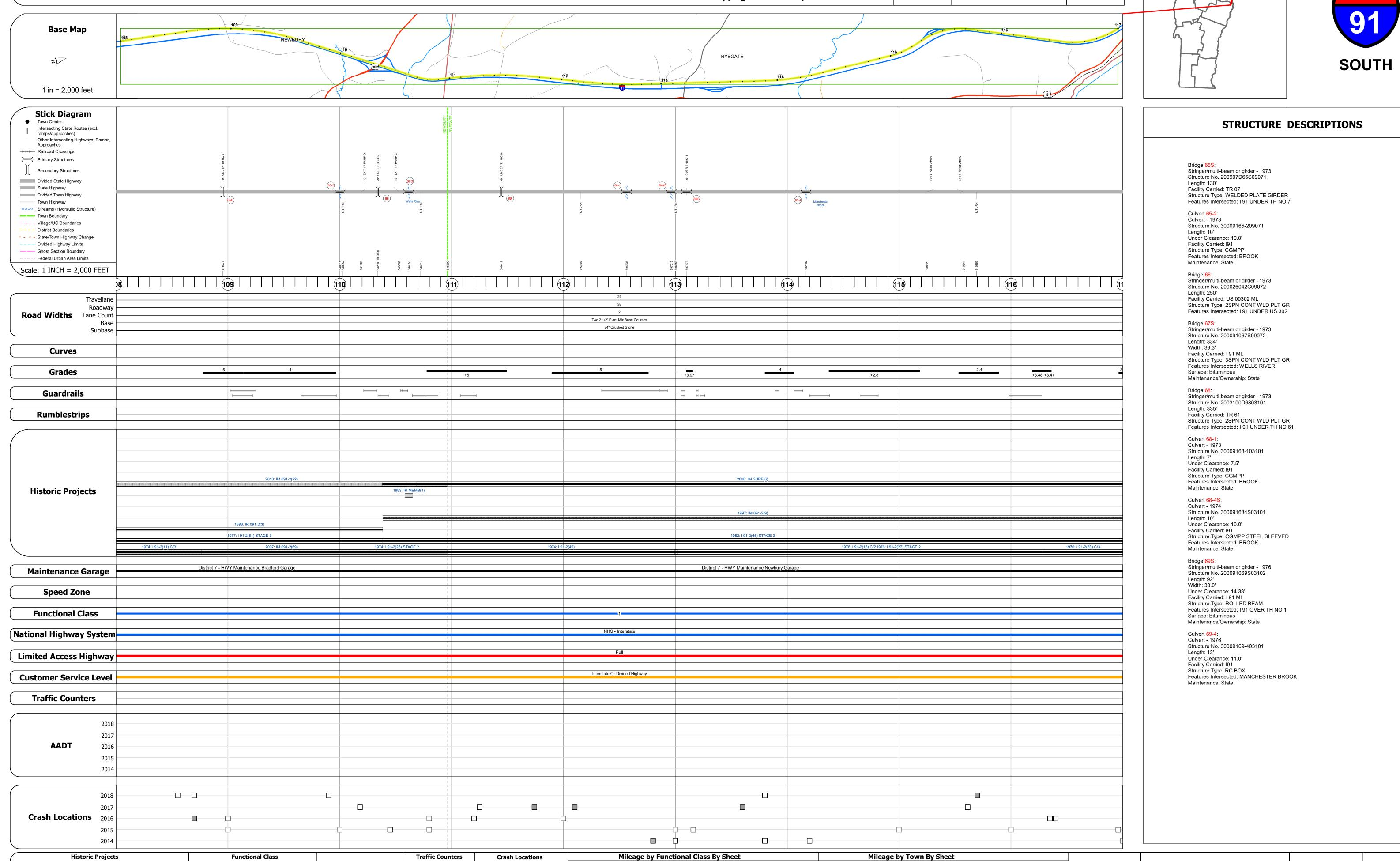
Route Log and Progress Chart

DRAFT Please Note: Errors and Omissions May Exist. Contact the VTrans Mapping Section with questions or concerns.

DISTRICT TOWN ROUTE RYEGATE, NEWBURY I-91

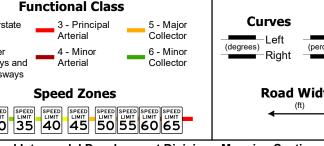


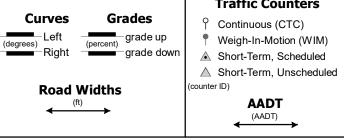




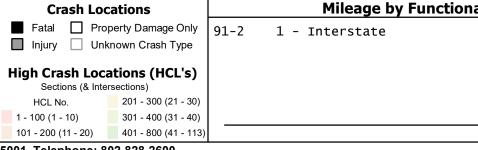
/	Historic Projects	
Unknown	Bituminous Concrete	Surface Treated
Retreatment	Bituminous Macadam	Gravel
Resurface	Cold Plane and	☐ Plant Mix
■ Bituminous Mix	Bituminous Concrete	Reclaimed Base and
Skinny Mix	Concrete	Bituminous Concrete
Bituminous Seal	 Gravel	

Fur	Functional Class			
1 - Interstate System	3 - Principal Arterial	5 - M Colle		
2 - Other Freeways and Expressways	4 - Minor Arterial	6 - M Colle		
Speed Zones				
SPEED SPEED SPEED	SPEED SPEED SPEEDS	PEEDISPEEDISP		









Mileage by Town By Sheet 9.000 ETE - I091-0000S 9.0 of 177.432 Page Total Mileage: 9.000 mi Page Total Mileage: 9.0 mi

TOWN Date: 12/03/19 13 of 20 **RYEGATE, NEWBURY** TWN mileage: 108.0 to 117.0

DISTRICT

ROUTE I-91 ETE mileage: 108.0 to 117.0