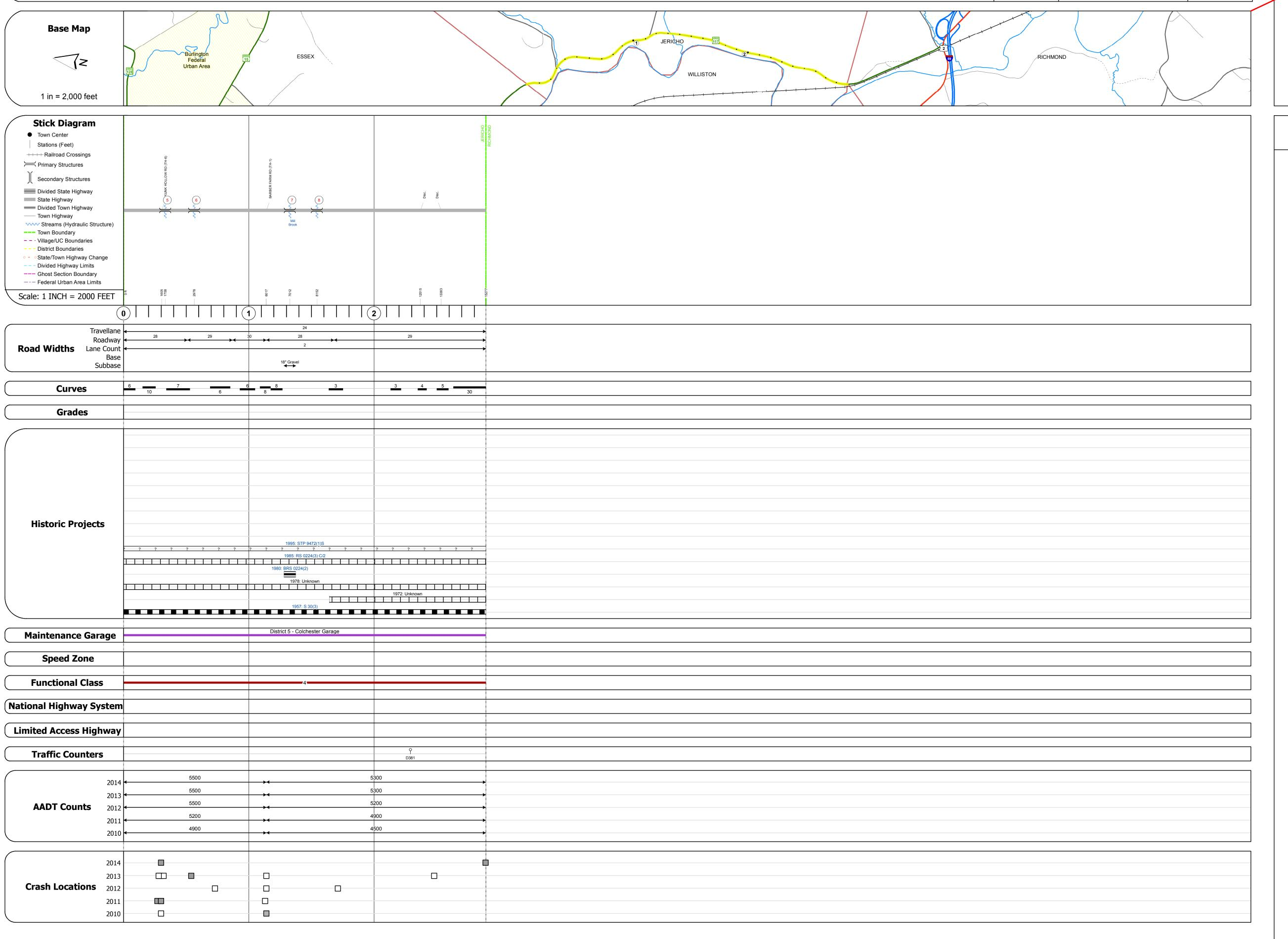
Route Log and Progress Chart

DRAFT Please Note: Errors and Omissions May Exist. Contact the VTrans Mapping Section with questions or concerns.

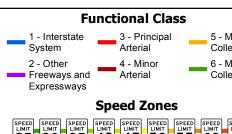
DISTRICT TOWN ROUTE JERICHO VT-117

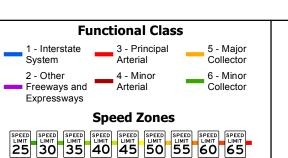






STRUCTURE	DESCRIPTIONS
Culvert 5: Culvert - 1957 Structure No. 300224000504091	
Length: 10' Under Clearance: 11.0' Facility Carried: VT117 Bridge Type: MULTIPLATE PIPE Features Intersected: BROOK Maintenance: State	
Culvert 6: Culvert - 1957 Structure No. 300224000604091 Length: 6' Under Clearance: 6.0' Facility Carried: VT117 Bridge Type: CGMP Features Intersected: BROOK Maintenance: State	
Bridge 7: Stringer/multi-beam or girder - 1979 Structure No. 200224000704092 Length: 66' Width: 40.0' Facility Carried: VT 00117 ML Bridge Type: ROLLED BEAM Features Intersected: MILL BROOK Surface: Bituminous Maintenance/Ownership: State	
Culvert 8: Culvert - 1957 Structure No. 300224000804091 Length: 6' Under Clearance: 6.0' Facility Carried: VT117 Bridge Type: CGMPP Features Intersected: BROOK Maintenance: State	





	Road Widths ← (ft) →	-
up down	Traffic Counters (counter ID)	
National Life	Drive. Montpelier. VT 05633	_

hs	AADT			
•	(count)			
nters	Crash Locations			
	Fatal Property Damage O			
	Injury Unknown Crash Typ			

AADT	
(count) →	03
Crash Locations	
Fatal Property Damage Only	y
■ Injury □ Unknown Crash Type	

	Mileage by Functional Class By Sheet			
03	5-1	4 - Minor Arterial		2.8
_				
			Page Total Mileage:	2.893

	Mileage by Town By Sheet		
2.893	JERICHO - V117-0409	2.893 of 2.893	DISTRICT
			5
393 mi	P	age Total Mileage: 2.893 mi	

TOWN Date: 11/15/16 1 of 1 **JERICHO** TWN mileage: 4.431 to 7.324 0.0 to 2.893

ROUTE

VT-117

ETE mileage: