## VITANS Working to Get You There Vermont Agency of Transportation

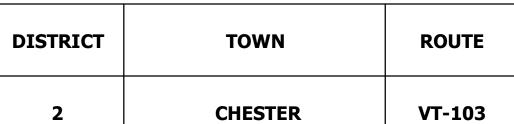
## **Route Log and Progress Chart**

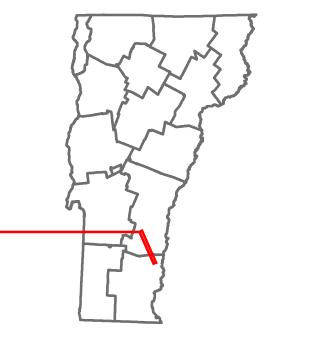
Please Note: Errors and Omissions May Exist.
Contact the VTrans Mapping Section with questions or concerns.

DISTRICT

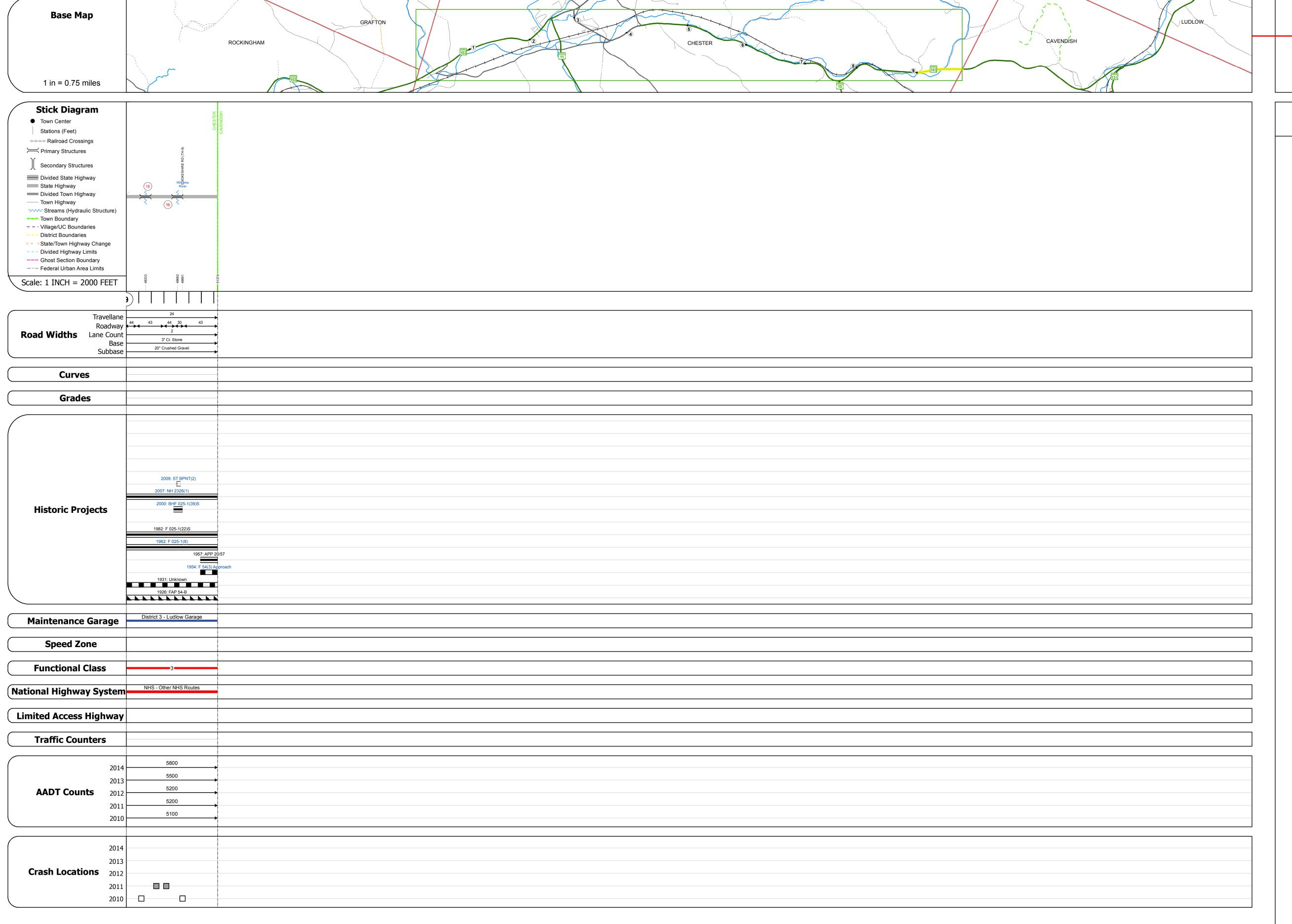
TOWN

CHESTER









| STRUCTURE DESCRIPTIONS   |
|--|
| Culvert 15: Culvert - 1962 Structure No. 300025001514071 Length: 6' Under Clearance: 3.5' Facility Carried: VT103 Bridge Type: ACCGMPA Features Intersected: BROOK Maintenance: State  Bridge 16: Stringer/multi-beam or girder - 1962 Structure No. 200025001614072 Length: 162' Width: 30.2' Facility Carried: VT 00103 ML Bridge Type: 3 SPAN ROLLED BEAM Features Intersected: WILLIAMS RIVER Surface: Bituminous Maintenance/Ownership: State |
|  |

| Historic Projects  | Functional Class   | Curves               | Road Widths                    | AADT  | Mileage by Functional Class By Shee | et                      | Mileage by Town By Sheet |                             |          |         |                                       |                               |
|--|--|----------------------|--------------------------------|---|-------------------------------------|-------------------------|--------------------------|-----------------------------|----------|---------|---------------------------------------|-------------------------------|
| Unknown  Retreatment  Resurface  Cold Plane and  Unknown  Bituminous Concrete  Gravel  Plant Mix   | 1 - Interstate 3 - Principal 5 - Major Collector  2 - Other 4 - Minor 6 - Minor Collector  Freeways and Arterial Collector   | (degrees) Left Right | <b>←</b> (ft)                  | (count)   | 025-1 3 - Other Principal Arterial  | 0.730                   | CHESTER - V103-1407      | 0.73 of 9.73                | DISTRICT | TOWN    | Date: 11/15/16                        | ROUTE<br>VT-103               |
| Bituminous Mix Skinny Mix Concrete Bituminous Concrete Bituminous Concrete Bituminous Concrete Indicated plans available - http://vtransmap01.aot.state.vt.us/rp/dpr/Dlwebstore/ | Speed Zones  Speed Zones  Speed Zones  Speed Spe | Grades               | Traffic Counters  (counter ID) | Crash Locations  ■ Fatal □ Property Damage On □ Injury □ Unknown Crash Type | Page                                | Fotal Mileage: 0.730 mi |                          | Page Total Mileage: 0.73 mi | 2        | CHESTER | 2 of 2<br>TWN mileage:<br>9.0 to 9.73 | ETE mileage: 15.753 to 16.483 |