

Route Log and Progress Chart

DISTRICT DRAFT Please Note: Errors and Omissions May Exist. Contact the VTrans Mapping Section with questions or concerns.





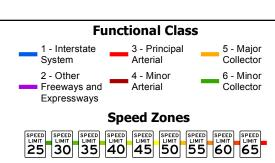
STRUCTURE DESCRIPTIONS

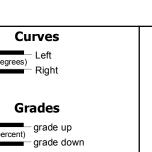


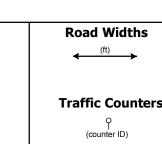
Base Map	LEMINGTON 25
1 in = 2,000 feet	
Stick Diagram Town Center Stations (Feet) HH-H-H Railroad Crossings	
Primary Structures Secondary Structures Divided State Highway State Highway Divided Town Highway Town Highway Vor Streams (Hydraulic Structure) Town Boundary Village/UC Boundaries Jostate/Town Highway Change	
Divided Highway Limits Ghost Section Boundary Federal Urban Area Limits Scale: 1 INCH = 2000 FEET	
Road Widths Road Widths Lane Count Base Subbase	f H
Curves	
Grades	
Historic Projects	
Maintenance Garage	
Speed Zone	
Functional Class	
National Highway System	
Limited Access Highway	
Traffic Counters	
2014 2013 AADT Counts 2012 2011 2010	
2014 2013 2012 2011 2010	

Historic Projects						
Unknown Retreatment	Bituminous Concrete Bituminous Macadam	Surface Treated Gravel				
Resurface	Cold Plane and Bituminous Concrete	Plant Mix				
Bituminous Mix Skinny Mix	Concrete	Reclaimed Base and Bituminous Concrete				
Bituminous Seal	 Gravel					

Fu	nctional Class				
1 - Interstate System	3 - Principal Arterial	5 - Ma Collec			
2 - Other Freeways and Expressways	4 - Minor Arterial	6 - Mil Collec			
Speed Zones					
SPEED SPEED SPEED LIMIT	SPEED				







AADI	
(count)	0
ash Locations	
☐ Property Damage Only	
Unknown Crash Type	

	Mileage by Full		
	0322	5 - Major Collector	
ns			
Damage Only Crash Type			

Mileage by Functional Class By Sheet Page Total Mileage: 0.013 mi

Mileage by Town By Sheet 0.013 LEMINGTON - V026-0512 Page Total Mileage: 0.013 mi

0.013 of 0.013 **DISTRICT**

TOWN LEMINGTON Date: 11/14/16 1 of 1 TWN mileage: 0.0 to 0.013 0.0 to 0.013