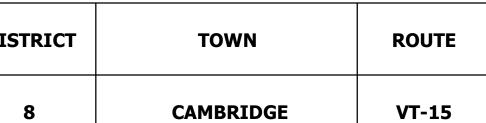
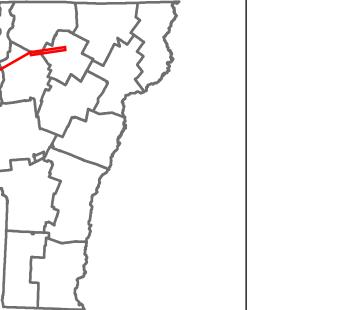
## **Route Log and Progress Chart**

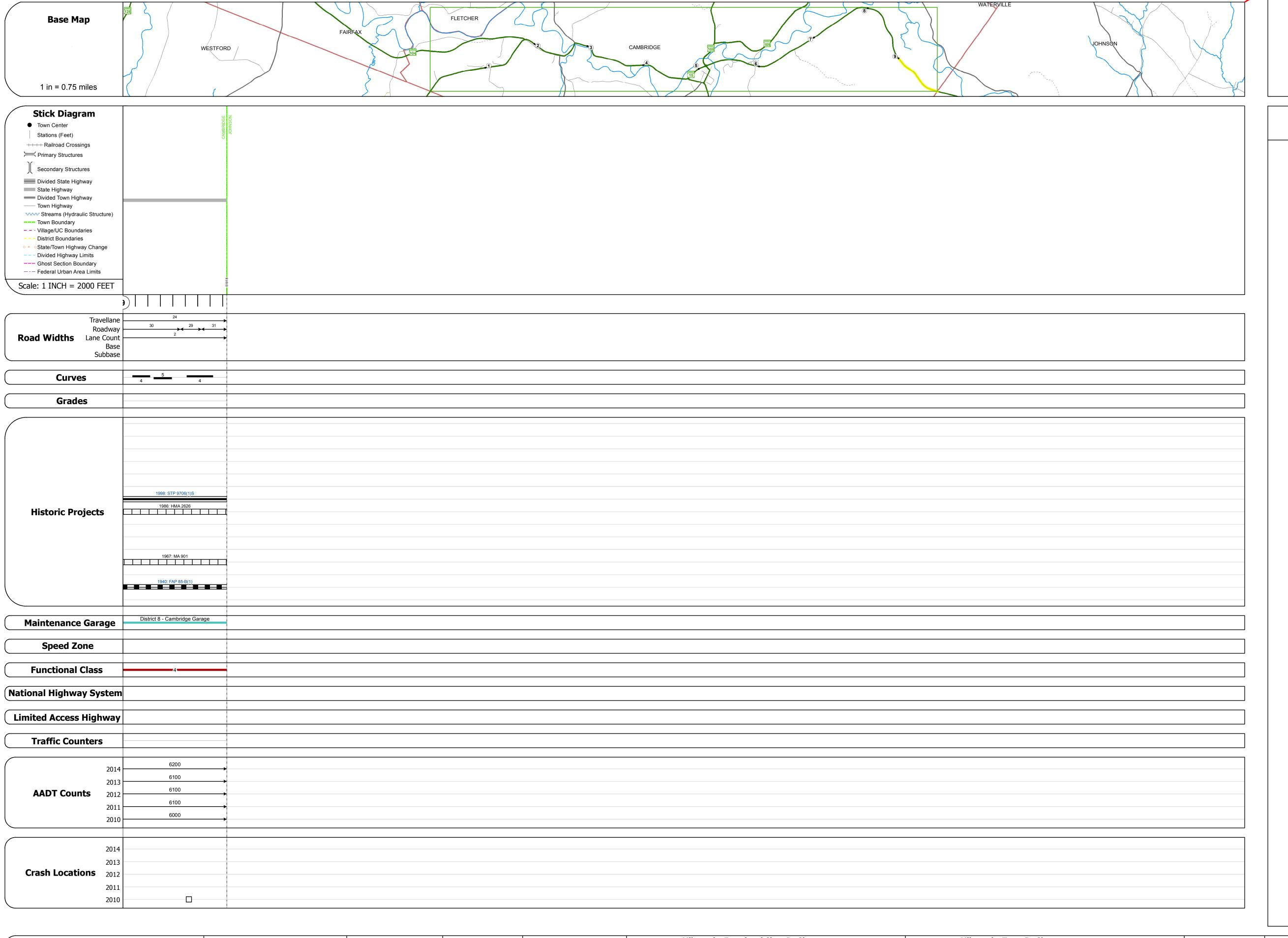
**DISTRICT DRAFT** Please Note: Errors and Omissions May Exist. **CAMBRIDGE** Contact the VTrans Mapping Section with questions or concerns.





STRUCTURE DESCRIPTIONS





Historic Projects	Functional Class	Curves	Road Widths	AADT	Mileage by Functional Class B	sy Sheet	Mileage by Town By Sheet					
Unknown Bituminous Concrete Surface Treated	1 - Interstate 3 - Principal 5 - Major System Arterial Collector	(degrees)	<b>←</b> (ft)	<b>←</b> (count)	030-2 4 - Minor Arterial	0.833	CAMBRIDGE - V015-0802	0.833 of 9.833	DISTRICT	TOWN	Date: 11/14/16	ROUTE
Retreatment Bituminous Macadam Gravel	2 - Other 4 - Minor 6 - Minor	─ <b>■■■</b> ─ Right							<b>D10111101</b>		, , ,	
Resurface — Cold Plane and — Figure 1917  Bituminous Concrete — Reclaimed Base and	Freeways and Arterial Collector Expressways	Grades	Traffic Counters	Crash Locations								VT-15
Skinny Mix  Concrete  Bituminous Concrete	Speed Zones	grade up	γ γ	Fatal Property Damage Only						CAMPRIDGE	2 of 2	ETE mileage:
Bituminous Seal  Gravel	SPEED	(percent) grade down	(counter ID)	☐ Injury ☐ Unknown Crash Type					8	CAMBRIDGE	TWN mileage:	30.8 to 31.633
Indicated plans available - http://vtransmap01.aot.state.vt.us/rp/dpr/DIwebstore/	25 30 35 40 45 50 55 60 65					Page Total Mileage: 0.833 mi		Page Total Mileage: 0.833 mi			9.0 to 9.833	, J