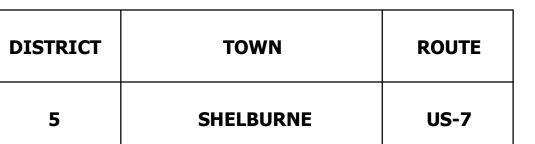
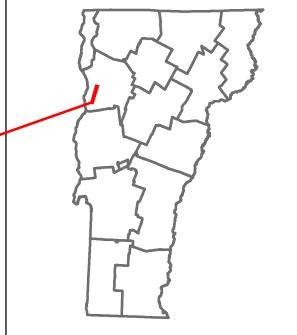
Base Map

Route Log and Progress Chart

DRAFT Please Note: Errors and Omissions May Exist. Contact the VTrans Mapping Section with questions or concerns.





Culvert 145: Culvert - 2005

Length: 17' Facility Carried: US7

Maintenance: State

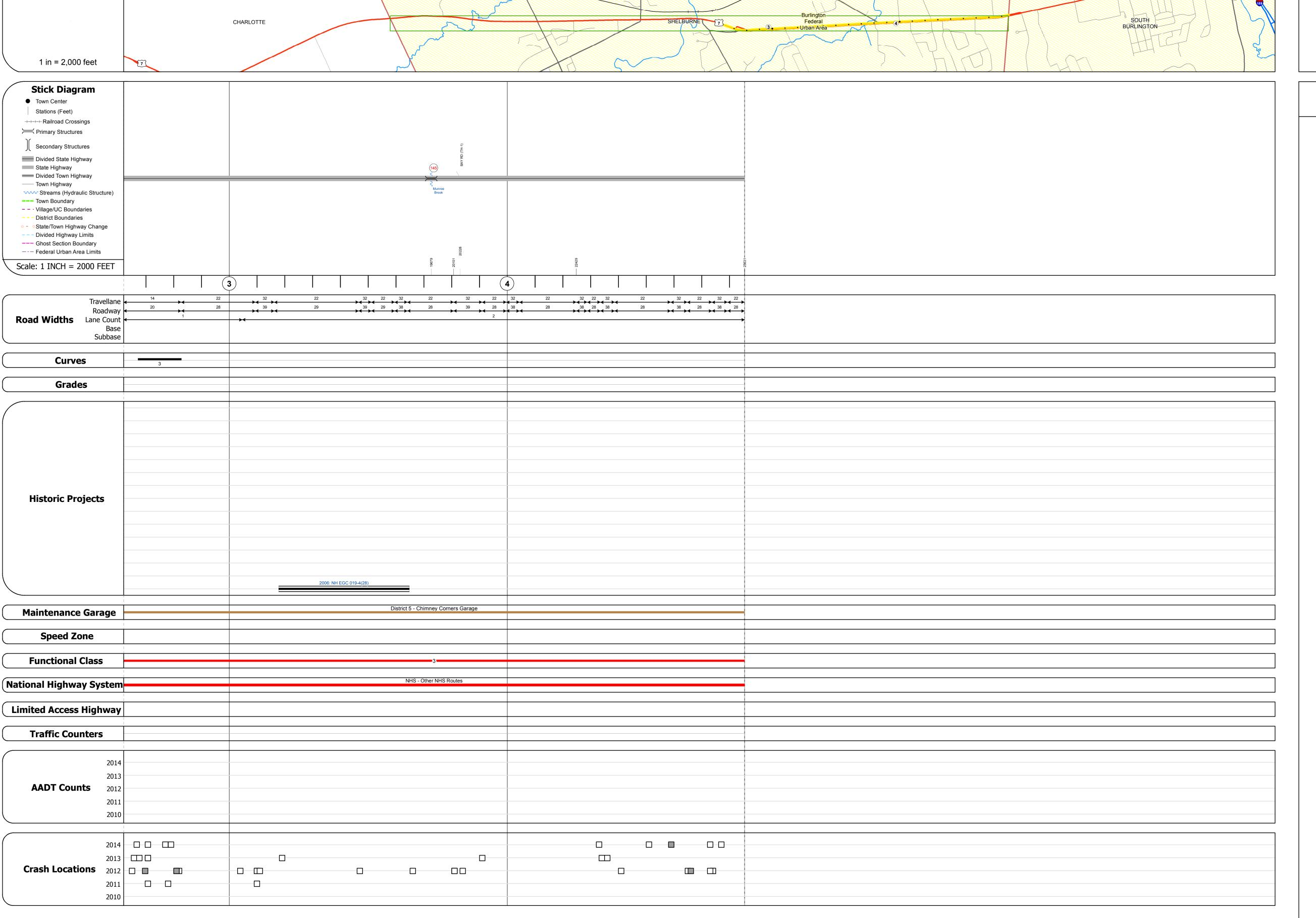
Structure No. 300019014504131

Bridge Type: PRECAST SEG BOX

Features Intersected: MUNROE BROOK



STRUCTURE DESCRIPTIONS



	II .	1
TOWN	Date: 11/14/16	ROUTE
TOWN	Date: 11/14/16 1 of 1	ROUTE US-7 ETE mileage: 126.457 to 128.691

Fatal Property Damage Only

		Mileage by Functional Class By Sheet	
	019-4	4 3 - Other Principal Arterial	2.234
only be	_		
	Ĺ	Page Total Mileage:	2.234 mi

	Mileage by Town By Sheet		
34 SHELBURNE - U007-0413S 2.234 of		2.234 of 2.234	
mi		Page Total Mileage: 2.234 mi	

DISTRICT	TOWN	Date: 11/14/16
5	SHELBURNE	1 of 1 TWN mileage: 2.62 to 4.854