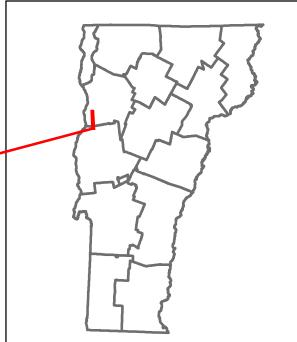
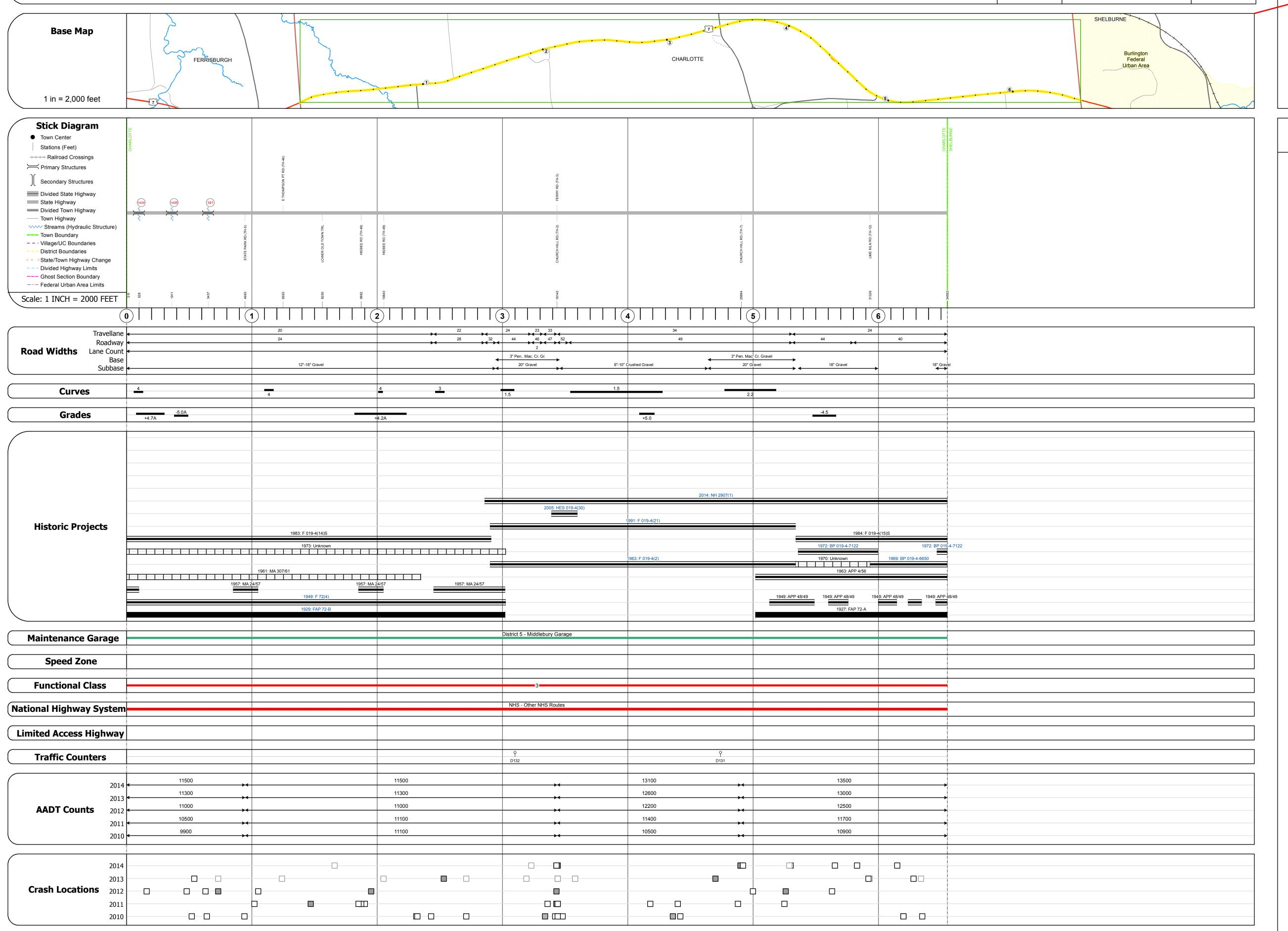
Route Log and Progress Chart

DRAFT Please Note: Errors and Omissions May Exist. Contact the VTrans Mapping Section with questions or concerns.

DISTRICT TOWN ROUTE US-7 CHARLOTTE



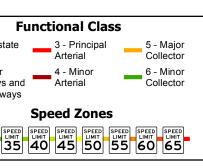




	_
STRUCTURE	DESCRIPTIONS
Culvert 140A: Culvert - 1949 Structure No. 300091140A04041 Length: 6' Under Clearance: 5.0' Facility Carried: US7 Bridge Type: ACCGMP Features Intersected: CATTLE PASS Maintenance: State Culvert 140B: Culvert - 1949 Structure No. 300091140B04041 Length: 6' Under Clearance: 5.0' Facility Carried: US7 Bridge Type: ACCGMP Features Intersected: CATTLE PASS Maintenance: State Culvert 141: Culvert - 1929 Structure No. 300019014104041 Length: 9' Under Clearance: 6.5' Facility Carried: US7 Bridge Type: RC BOX CULVERT Features Intersected: BROOK Maintenance: State	DESCRIPTIONS

ŀ	Historic Projects	
Resurface Bituminous Mix	Bituminous Concrete Bituminous Macadam Cold Plane and Bituminous Concrete Concrete Gravel	Surface Treated Gravel Plant Mix Reclaimed Base and Bituminous Concrete

Fu	nctional Class	
1 - Interstate System	3 - Principal Arterial	5 - Ma Collec
2 - Other Freeways and Expressways	4 - Minor Arterial	6 - Mir Collec
	Speed Zones	
SPEED SPEED SPEED LIMIT	SPEED SPEED SPEED SPEED LIMIT LIMIT LIMIT	



Curves	
(degrees) Left Right	
Grades	
(percent) grade up	
grade down	
oping Section, 1 National Life	Dr

Road Widths	AADT
← (ft)	∢ (count)
Traffic Counters (counter ID)	Crash Loca ■ Fatal □ Proper □ Injury □ Unknow
Montpelier VT 0563	3-5001 Telephone: 802-

AADT (count)			
	atal		Locations Property Damage Only Unknown Crash Type

	Mileage by Functional Class By Sheet				
	019-4	3 - Other Principal Arterial		6.55	
age Only sh Type					
	-		Page Total Mileage:	6.550 r	

	Mileage by Town By Sheet	<u>. </u>	
0	CHARLOTTE - U007-0404	6.55 of 6.55	
mi		Page Total Mileage: 6.55 mi	

DISTRICT	TOWN	Date: 11/14/16	ROUTE US-7
5	CHARLOTTE	1 of 1 TWN mileage: 0.0 to 6.55	ETE mileage: 117.287 to 123.837