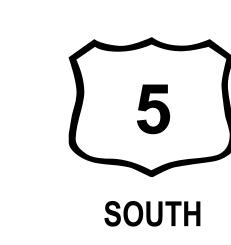
Route Log and Progress Chart

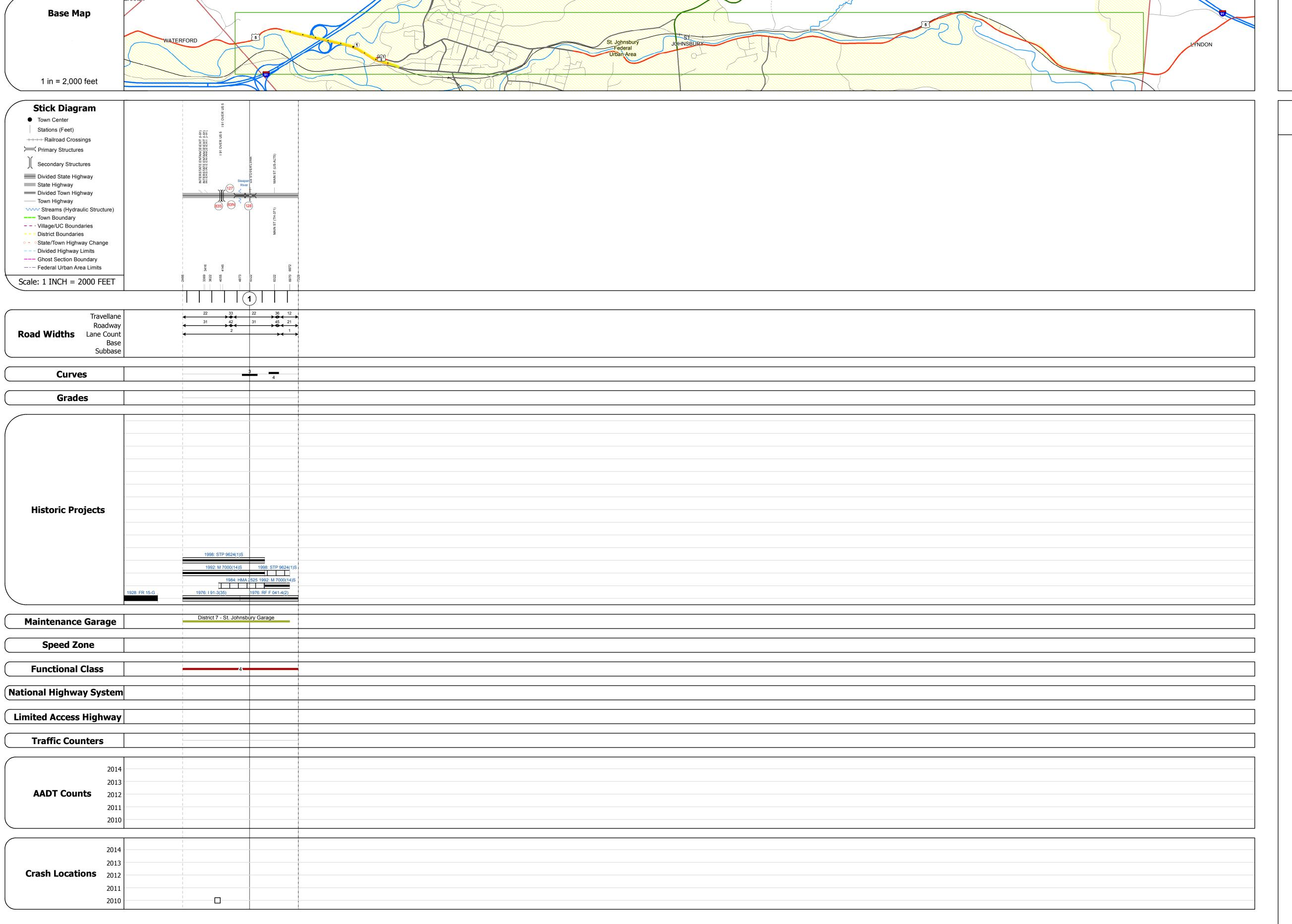
DRAFT Please Note: Errors and Omissions May Exist. Contact the VTrans Mapping Section with questions or concerns.

DISTRICT TOWN ROUTE ST. JOHNSBURY US-5

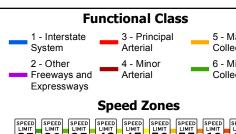


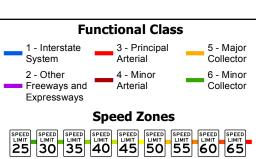


STRUCTURE DESCRIPTIONS



Bridge 83S: Stringer/multi-beam or girder - 1978 Structure No. 200091083S03112 Length: 216' Width: 46.5' Under Clearance: 14.42' Facility Carried: I 00091 ML Bridge Type: 2 SP CONT WLD PL GIR Features Intersected: I 91 OVER US 5 Surface: Bituminous Maintenance/Ownership: State
Bridge 83N: Stringer/multi-beam or girder - 1978 Structure No. 200091083N03112 Length: 216' Width: 46.5' Under Clearance: 14.83' Facility Carried: I 00091 ML Bridge Type: 2 SP CONT WLD PL GIR Features Intersected: I 91 OVER US 5 Surface: Bituminous Maintenance/Ownership: State
Culvert 127: Culvert - 1975 Structure No. 207000012703112 Length: 42' Facility Carried: US 00005 ML Bridge Type: TWIN CELL RC BOX Features Intersected: SLEEPERS RIVER Maintenance/Ownership: State
Culvert 128: Culvert - 1976 Structure No. 207000012803112 Length: 26' Under Clearance: 22.42' Facility Carried: US 00005 ML Bridge Type: MULTI PLT PIPE ARCH Features Intersected: US 5 OVER LVRR Maintenance/Ownership: State





Mileage by Functional Class By Sheet | 7000 4 - Minor Arterial

Page Total Mileage: 0.921 mi

Mileage by Town By Sheet ST. JOHNSBURY - U005-0311S Page Total Mileage: 0.921 mi

0.921 of 0.921 **DISTRICT**

TOWN Date: 11/14/16 1 of 1 ST. JOHNSBURY TWN mileage: 0.467 to 1.388

ROUTE ETE mileage: 136.202 to 137.123