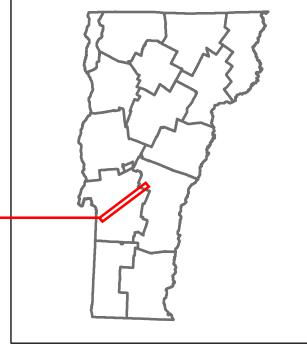


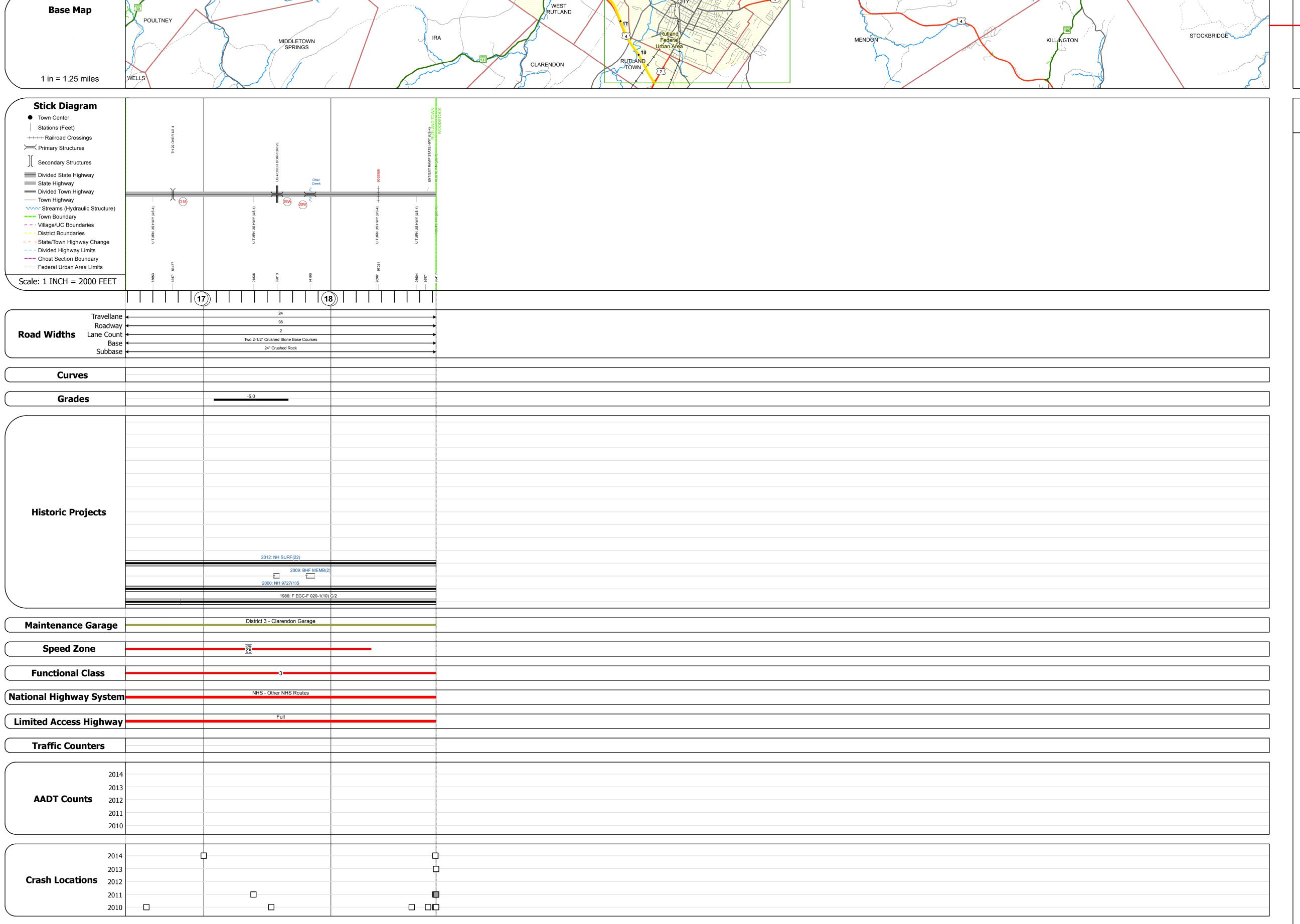
Route Log and Progress Chart

DRAFT Please Note: Errors and Omissions May Exist. Contact the VTrans Mapping Section with questions or concerns.

DISTRICT TOWN ROUTE US-4 **RUTLAND TOWN**



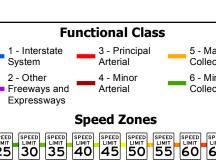


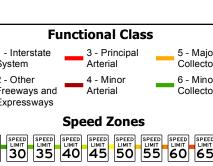


STRUCTURE	DESCRIPTIONS
Bridge D18: Stringer/multi-beam or girder - 1984 Structure No. 2011200D1811201 Length: 370' Width: 27.9' Under Clearance: 16.17' Facility Carried: TR 0TH22 Bridge Type: 4SP CONT WELDED GIR Features Intersected: TH 22 OVER US 4 Surface: Bituminous Maintenance/Ownership: State Bridge 19W: Stringer/multi-beam or girder - 1986 Structure No. 200020019W11202 Length: 247' Width: 36.8' Under Clearance: 33.67' Facility Carried: US 00004 ML Bridge Type: 3SP CONT WELDED GIR Features Intersected: US 4 OVER DORR Surface: Bituminous	DRIVE
Maintenance/Ownership: State Bridge 20W: Stringer/multi-beam or girder - 1986 Structure No. 200020020W11202 Length: 364' Width: 36.8' Facility Carried: US 00004 ML Bridge Type: 3SP CONT WELDED GIR Features Intersected: OTTER CREEK Surface: Bituminous Maintenance/Ownership: State	

	Historic Projects		
Unknown Retreatment Resurface Bituminous Mix Skinny Mix Bituminous Seal	Bituminous Concrete Bituminous Macadam Cold Plane and Bituminous Concrete Concrete Gravel	Surface Treated Gravel Plant Mix Reclaimed Base and Bituminous Concrete	

Fu	inctional Class	
1 - Interstate System	3 - Principal Arterial	5 - I Coll
2 - Other Freeways and Expressways	4 - Minor Arterial	6 - I Coll
	Speed Zones	
SPEED SPEED SPEED LIMIT	SPEED SPEED SPEED SPEED LIMIT LIMIT	





Fatal Property Damage Only ■ Injury □ Unknown Crash Type

Mileage by Functional Class By Sheet 020-1 3 - Other Principal Arterial Page Total Mileage: 2.4

	Mileage by Town By Sheet	
2.445	RUTLAND TOWN - U004-1120W	2.445 of 2.445
		<u> </u>
2.445 mi		Page Total Mileage: 2.445 mi

DISTRICT	TOWN	Date: 11/12/1
3	RUTLAND TOWN	1 of 1 TWN mileage: 16.384 to 18.82

16.384 to 18.829