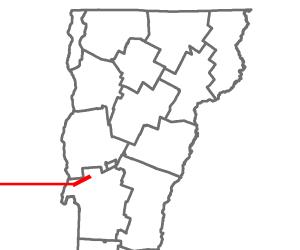
Route Log and Progress Chart

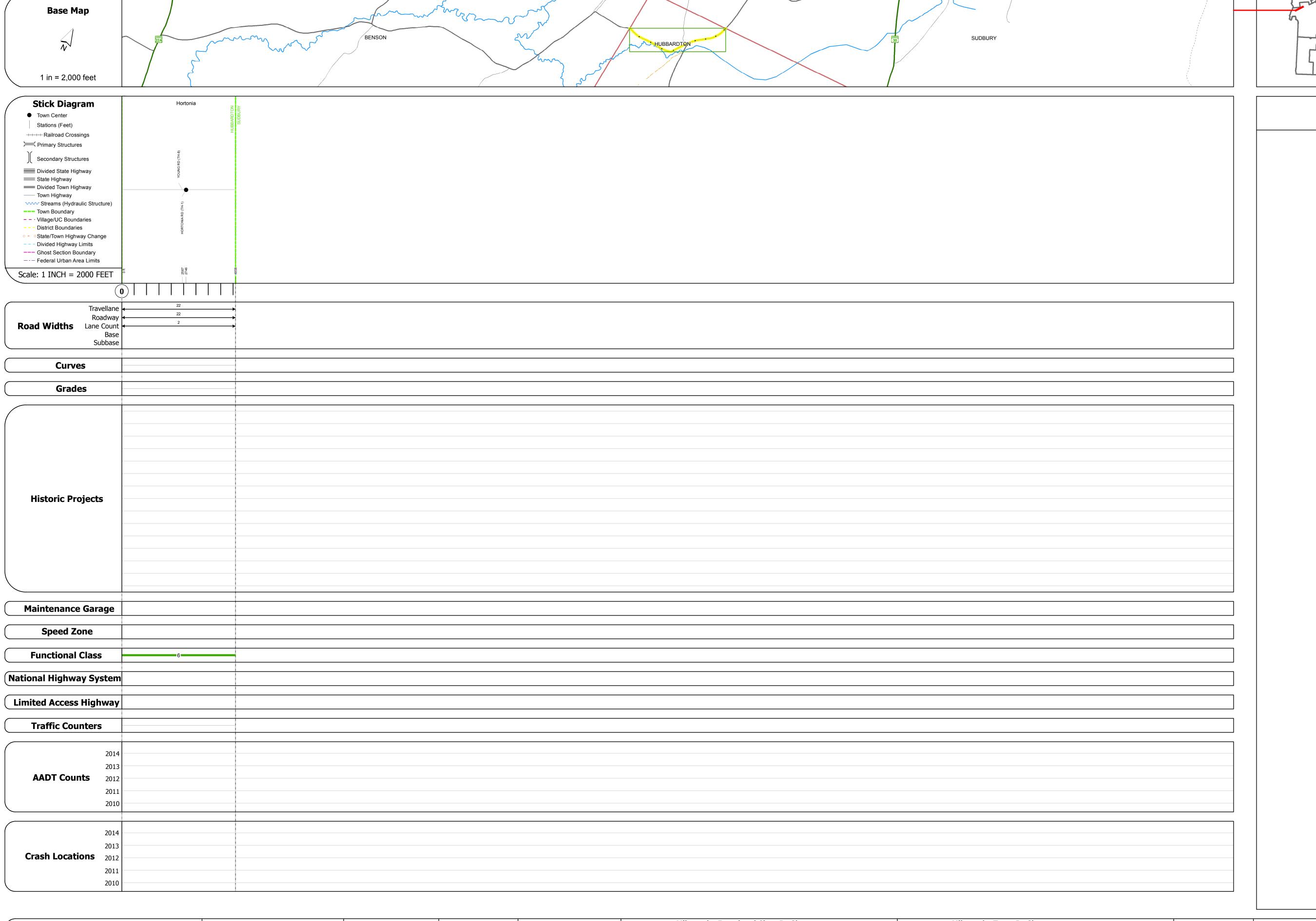
DRAFT Please Note: Errors and Omissions May Exist. Contact the VTrans Mapping Section with questions or concerns.

DISTRICT TOWN ROUTE Min-0592 **HUBBARDTON**



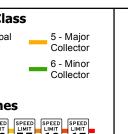


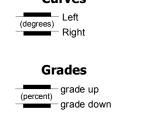
STRUCTURE DESCRIPTIONS

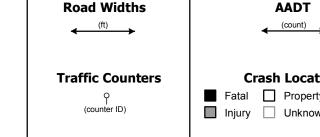


	Historic Projects	
Unknown Retreatment Resurface Bituminous Mix Skinny Mix	Bituminous Concrete Bituminous Macadam Cold Plane and Bituminous Concrete Concrete	Surface Treated Gravel Plant Mix Reclaimed Base and Bituminous Concrete
Bituminous Seal	L Gravel	

Functional Class				
1 - Interstate System	3 - Principal Arterial	5 - Ma Collec		
2 - Other Freeways and Expressways	4 - Minor Arterial	6 - Mir Collec		
Speed Zones				
SPEED SPEED SPEED LIMIT	SPEED SPEED SPEED SPE LIMIT LIMIT LIMIT			









		Mileage by Functional Class I	unctional Class By Sheet	
	0592	6 - Minor Collector		
ns				
amage Only				
Crash Type				
			Page Tot	

By Sheet	Mileage by Town By Sheet		
0.920	HUBBARDTON - S05921108	0.92 of 0.92	
Page Total Mileage: 0.920 mi	-	Page Total Mileage: 0.92 mi	

ROUTE

Min-0592

ETE mileage: 4.24 to 5.16