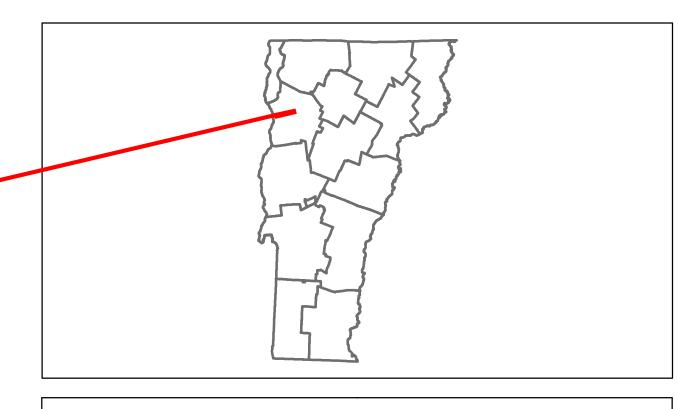
VITANS Working to Get You There Vermont Agency of Transportation

Route Log Progress Chart


Please Note: Errors and Omissions May Exist.
Contact the VTrans Mapping Unit with questions or concerns.


DRAFT

DISTRICT TOWN ROUTE
5 WINOOSKI VT-15



Base Map South BURLINGTON Stick Diagram --- Town Boundary --- Village-UC Boundaries --- Dearto Boundaries





DESCRIPTION BLOCK

Bridge 1A:
Stringer/multi-beam or girder - 1962
Structure No. 200089072S04182
Length: 167'
Height: 0.0'
Weight Limit: 0
Facility Carried: I 00089 ML
Bridge Type: 3-SP ROLLED BEAM
Features Intersected: I 89 OVER VT15

Bridge 1:
Stringer/multi-beam or girder - 1962
Structure No. 200089072N04182
Length: 167'
Height: 0.0'

Weight Limit: 0

Facility Carried: I 00089 ML

Bridge Type: 3-SP ROLLED BEAM Features Intersected: I 89 OVER VT15

2011

2009 2008 2008

Crash Locations 2010