
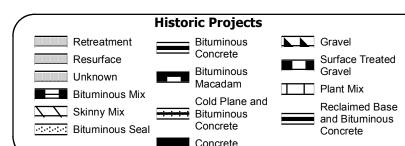
DISTRICT TOWN ROUTE DRAFT Route Log Progress Chart Please Note: Errors and Omissions May Exist. **FRANKLIN** Min-0808 Contact the VTrans Mapping Unit with questions or concerns. Base Map HIGHGATE FRANKLIN 1 in = 2,000 feet Stick Diagram --- Town Boundary - - Village/UC Boundaries --- District Boundaries - State/Town Highway Change --- Divided Highway Limits --- Ghost Section Boundary ---- FAU Limits Streams Town Center Primary Structures Secondary Structures Stations (Feet) +++++ Railroad Crossings Divided State Highway State Highway Divided Class 1 Town Highway Class 1 Town Highway Scale:1in = 2000 FEET Travellane Roadway Road Widths Lane Count Subbase Curves Grades **Historic Projects** Maintenance Garage **Traffic Counters Functional Class** Speed Zone

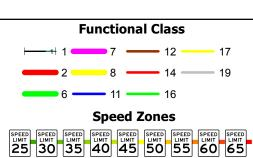


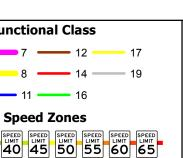


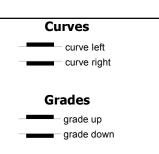
2009 2008

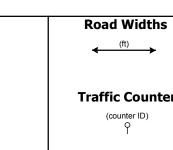
AADT Counts

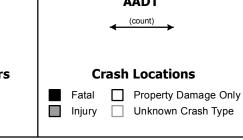
Crash Locations 2010

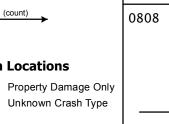


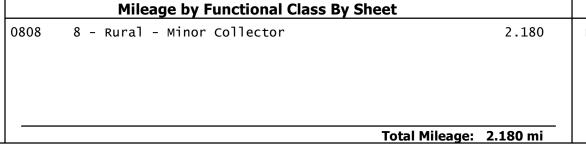












Mileage by Town By Sheet 2.180 FRANKLIN - S08080607 2.18 of 2.18 Total Mileage: 2.18 mi

TOWN DISTRICT Date: 04/01/14 1 of 1 **FRANKLIN** TWN mileage: 0.0 to 2.18

ROUTE

Min-0808

ETE mileage:

2.53 to 4.71