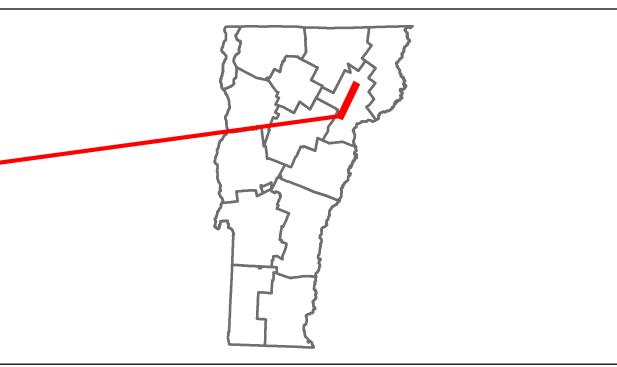
Route Log Progress Chart


DRAFT Please Note: Errors and Omissions May Exist. Contact the VTrans Mapping Unit with questions or concerns.

DISTRICT ROUTE TOWN DANVILLE Min-0752





Village/UC Boundaries District Boundaries State/Town Highway Change Divided Highway Limits - Ghost Section Boundary - FAU Limits - Streams - Town Center - Primary Structures	BRUCE BADGER MEMORIAL HWY (TH-2) COLES POND RD (TH-22)	POPEBROOK RD (TH-27)	STANNARD MTN RD (TH-28)	MCDOWELL RD (TH-26)	(I+33)	TAMPICO RD (TH:31)		WHEEL
Secondary Structures Stations (Feet) HHAMIT Railroad Crossings Divided State Highway State Highway Divided Class 1 Town Highway Class 1 Town Highway	BRUCE BADGER MEMORIAL HWY (TH-2)	MCREYNOL DS RD (TH-32) BLOOK		North Brook	N CHURCH RD (TH-34)	1 Pooch 1 Pooc	TAMPICO RD (TH42) (TH43)	80
Scale:1in = 2000 FEET	0 11	5806 ————————————————————————————————————	9766	1452	1700 —	1900:	2138	2655
	0	1	2		3	4		5
Travellane								



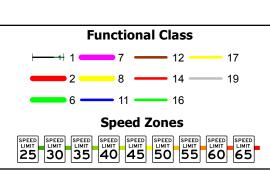
DESCRIPTION BLOCK	<

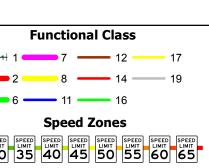
Culvert 27: Culvert - 2005 Structure No. 100303002703031 Length: 25'
Weight Limit: 0
Facility Carried: C3030
Bridge Type: PRECAST CONC ARCH
Features Intersected: HOUGHTON BROOK Maintenance/Ownership: Town

2008

Crash Locations 2010

Functional Class	
├── + 1 ── ─ 7 ── ─ 12 ─ ──	1
2 8 — 14 —	1
6 — 11 — 16	
Speed Zones	
SPEED	-





Curves
curve left
curve right
Grades
grade up
─ ■■■ ─ grade down

DISTRICT