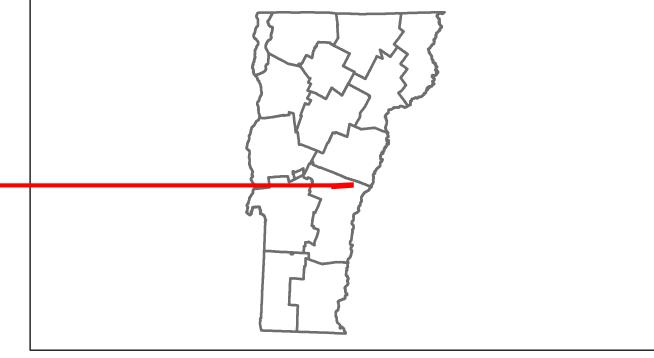
## **Route Log Progress Chart**

Please Note: Errors and Omissions May Exist. Contact the VTrans Mapping Unit with questions or concerns.

**DRAFT** 

**DISTRICT TOWN ROUTE SHARON** Min-0620



## **DESCRIPTION BLOCK**

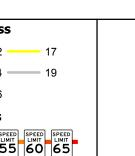
Bridge 13:
Tee Beam - 1929
Structure No. 101417001314171
Length: 34'
Width: 21.0'
Facility Carried: C2004
Bridge Type: CONCRETE T-BEAM
Features Intersected: BROAD BROOK Surface: Gravel Maintenance/Ownership: Town


Bridge <mark>14</mark>: Tee Beam - 1928 Structure No. 101417001414171 Structure No. 101417001414171
Length: 34'
Width: 20.9'
Facility Carried: C2004
Bridge Type: CONCRETE T-BEAM
Features Intersected: BROAD BROOK Surface: Gravel Maintenance/Ownership: Town


| Base Map  | SHARON   |  |
|---|--|--|
| $\sim$  | ROYALTON   |  |
| 1 in = 2,000 feet   |  |  |
| Stick Diagram   |  |  |
| Town Boundary Village/UC Boundaries District Boundaries   |  |  |
| <ul><li>o - o State/Town Highway Change</li><li>o - o Divided Highway Limits</li><li>o - o Ghost Section Boundary</li></ul> | м мо   |  |
| — FAU Limits  ✓✓✓ Streams  ■ Town Center  | Da Moora 13 To the filmers Brook   |  |
| Primary Structures  Secondary Structures  | Broad Brook G  |  |
| Stations (Feet)   | No. 1  |  |
| Divided State Highway State Highway Divided Class 1 Town Highway  |  |  |
| Class 1 Town Highway  Scale:1in = 2000 FEET   | 4699 6261 1400 141400 171400 1914 171400 1914 19187 19 |  |
|   |  |  |
| Travellane Roadway Road Widths Lane Count   | ay   |  |
| Base<br>Subbase   | se   |  |
| Curves  |  |  |
| Grades  |  |  |
|   |  |  |
|   |  |  |
|   |  |  |
|   |  |  |
| Historic Projects   |  |  |
|   |  |  |
|   |  |  |
|   |  |  |
|   |  |  |
| Maintenance Garage  |  |  |
| Traffic Counters  | S6Y720Q Q  |  |
| Functional Class  | 8  |  |
| Speed Zone  |  |  |
| 2012  |  |  |
| AADT Counts 2010  |  |  |
| 2009  |  |  |
| 2012  |  |  |
| Crash Locations 2011 2010   |  |  |
| 2009<br>2008  |  |  |
|   |  |  |

|                 | <b>Historic Projects</b> |                  |
|-----------------|--------------------------|------------------|
| Retreatment     | Bituminous               | Gravel           |
| Resurface       | Concrete                 | Surface Treated  |
| Unknown         | Bituminous               | Gravel           |
| Bituminous Mix  | Macadam                  | Plant Mix        |
| Skinny Mix      | Cold Plane an Bituminous | d Reclaimed Base |
| Bituminous Seal | Concrete                 | and Bituminous   |

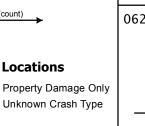
| Functional Class   |  |  |  |  |  |
|--|--|--|--|--|--|
| ├── <del>+</del> 1 <b>──</b> 7 <b>──</b> 12 <b>──</b> 17   |  |  |  |  |  |
| 2 8 — 14 — 19  |  |  |  |  |  |
| 6 —— 11 —— 16  |  |  |  |  |  |
| Speed Zones  |  |  |  |  |  |
| SPEED SPEED SPEED SPEED SPEED SPEED SPEED SPEED SPEED LIMIT LIMIT LIMIT 25 30 35 40 45 50 55 60 65 |  |  |  |  |  |
|  |  |  |  |  |  |











Mileage by Town By Sheet 2.42 of 2.42 2.420 SHARON - S06201417 Total Mileage: 2.42 mi

**TOWN DISTRICT** Date: 04/01/14 1 of 1 **SHARON** TWN mileage: 0.0 to 2.42

**ROUTE** 

Min-0620

ETE mileage: 9.88 to 12.3