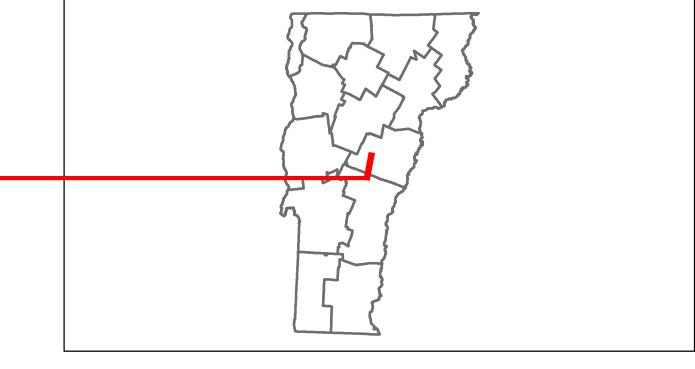
## **Route Log Progress C** BETHEL Base Map ROYALTON UNBRIDGE 1 in = 0.5 milesStick Diagram South Randolph --- Town Boundary - - - Village/UC Boundaries – – District Boundaries • - • State/Town Highway Change

Chart	DRAFT	DISTRICT	TOWN	ROUTE	
Chart	Please Note: Errors and Omissions May Exist. Contact the VTrans Mapping Unit with questions or concerns.	4	RANDOLPH	VT-14	



## **DESCRIPTION BLOCK**

Bridge <mark>40</mark>: Tee Beam - 1928

Surface: Bituminous

Length: 34'

Width: 20.5'

Structure No. 200147004009092

Facility Carried: VT 00014 ML Bridge Type: CONCRETE T-BEAM

Maintenance/Ownership: State

Features Intersected: SNOWS BROOK

Bridge <mark>29</mark>: Tee Beam - 1927 Structure No. 200147002909092 Length: 77' Width: 20.4' Facility Carried: VT 00014 ML Bridge Type: 2 SP CONC. T-BEAM Features Intersected: 2ND BRANCH WHITE R. Surface: Bituminous Maintenance/Ownership: State

BROOKFIELD

North Randolph

Culvert 30: Culvert - 1928 Structure No. 300147003009091 Length: 15' Under Clearance: 1.0' Facility Carried: VT14 Bridge Type: CONCRETE BOX Features Intersected: PEAK BROOK Maintenance: State

Culvert 32: Culvert - 1931 Structure No. 300147003209091 Under Clearance: 7.0' Facility Carried: VT14 Bridge Type: CONCRETE BOX Features Intersected: BROOK Maintenance: State

Bridge <mark>33</mark>: Slab - 1932 Structure No. 300147003309091 Length: 18' Width: 20.5' Under Clearance: 11.0' Facility Carried: VT14 Bridge Type: CONCRETE SLAB Features Intersected: PENNY BROOK Surface: Bituminous Maintenance: State

Bridge 35: Tee Beam - 1933

Length: 43' Width: 24.8'

Bridge 34: Stringer/multi-beam or girder - 1995 Structure No. 200147003409092 Length: 62' Width: 32.6' Facility Carried: VT 00014 ML Bridge Type: ROLLED BEAM Features Intersected: 2ND BRANCH WHITE R. Surface: Bituminous Maintenance/Ownership: State

Facility Carried: VT 00014 ML Bridge Type: CONCRETE T-BEAM Features Intersected: OSGOOD BROOK Surface: Bituminous Maintenance/Ownership: State Bridge 36: Stringer/multi-beam or girder - 1989 Structure No. 200147003609092 Length: 58' Width: 38.0' Facility Carried: VT 00014 ML

Features Intersected: 2ND BRANCH WHITE R.

Structure No. 200147003509092

Surface: Bituminous Maintenance/Ownership: State Culvert - 1932 Structure No. 300147003709091 Length: 12' Width: 22.5' Under Clearance: 8.0' Facility Carried: VT14 Bridge Type: CONCRETE BOX Features Intersected: BLAISDELL BROOK

Maintenance: State

Bridge Type: ROLLED BEAM

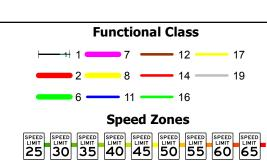
Bridge <mark>38</mark>: Tee Beam - 1932 Structure No. 200147003809092 Length: 95' Width: 20.8' Facility Carried: VT 00014 ML Bridge Type: 3 SPAN CONC T- BEAM Features Intersected: 2ND BRANCH WHITE R. Surface: Bituminous Maintenance/Ownership: State

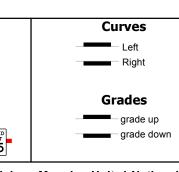
Stringer/multi-beam or girder - 1996 Structure No. 200147003909092 Length: 89' Width: 32.8' Facility Carried: VT 00014 ML Bridge Type: WELDED GIRDER Features Intersected: 2ND BRANCH WHITE R. Surface: Bituminous Maintenance/Ownership: State

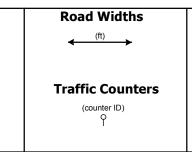
• - • State/Town Highway Change Divided Highway Limits Ghost Section Boundary FAU Limits Streams Town Center Primary Structures	86 TH-86 TH-86 TH-86 TH-86 TH-86 TH-86 TH-71) Second Branch White River  1033 Second White River  1033 Second White River	BRALEY RD (TH-64)  E RANDOLPH COMMON (TH-9)  (S)  (S)  (S)  (S)  (S)  (S)  (S)  (
Secondary Structures  Stations (Feet)  Highway  State Highway  Divided Class 1 Town Highway	ATT MGHT RD CLAY WIGHT BLOOK  AND THE BLOOK  AND TH	Osgood Second Blaisdell Second Branch Brook Brook Brook White River U H U OW BY OW HE RIVER OW HE RIVE
Scale: 1 INCH = 2000 FEET	1825   19492	22366 22366 22366 23371 23599 3538 3691 24199 24199 24199 24199
Travallana		4
Travellane Roadway <b>Road Widths</b> Lane Count	22 ×28 × 28 × 2	22 32 21 28 22
Base Subbase	3" Bit. Conc. 24" Cr. Stone	3" Bit. Conc. 24" Gravel 24" Gravel
Curves	4     6       6     9       8     4       4     6       5     5       5     5       5     5       5     5       5     5       5     5       5     5       5     5       5     5       5     5       5     5       5     5       5     5       6     10       6     10       8     5       5     5       6     10       8     5       5     5       6     10       8     5       5     5       6     10       8     5       5     5       6     10       9     8       4     4       8     5       5     5       9     8       4     4       8     5       5     5       6     10       9     8       4     4       8     5       5     5       6     10	7 5 8 — 6.7 — 5 — 6 4 5 7 4 5 4 4 3 6
Grades	-8.0 +7.0	<u>-9.0</u>
Historia Projecta		
Historic Projects	1993: STP 9320	(1)S
	1996: BRS 0147(4)  1983: RS 0147	1990: BRS 0147(11)S 1996: BRS 0147(14)
	1976: Unknow	
	1930: ST	1931: ST 80L-129C
Maintenance Garage	District 4 - Randolp	h Garage
Traffic Counters	\$6N125	Ο Ο Ο S6N019 S6N124
Functional Class	7	
Speed Zone		PFED STATE OF THE PER S
2012 2011 AADT Counts 2010 2009 2008	750 750 740 740 730	1100 1400 790  1100 1400 800  1100 1400 810  1100 1400 950
2012 2011 Crash Locations 2010 2009 2008		

RANDOLPH

East Randolph







			(count)
	Cı	rash	Locations
	Fatal Injury		Property Damage Only Unknown Crash Type
		]	

		Mileage by Functional Class By She	et	
	0147	7 - Rural - Major Collector		7.734
Only				
pe			Total Mileage:	7.734 mi

	Mileage by Town By Sheet		
.734	RANDOLPH - V014-0909	7.734 of 7.734	
4 mi		Total Mileage: 7.734 mi	

**ROUTE** 

VT-14

ETE mileage:

25.432 to 33.166