## VITALS Working to Get You There Vermont Agency of Transportation

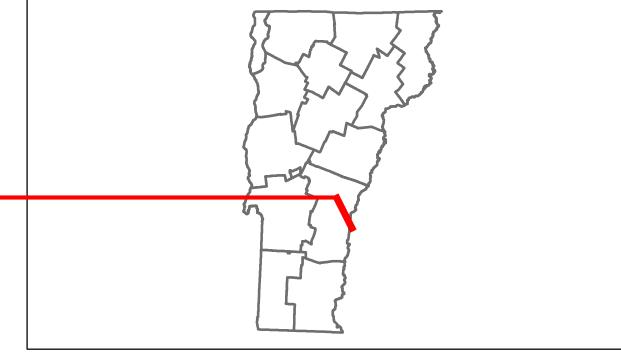
Base Map

## **Route Log Progress Chart**

Please Note: Errors and Omissions May Exist.
Contact the VTrans Mapping Unit with questions or concerns.

DISTRICT TOWN ROUTE

4 HARTLAND VT-12



## WOODSTOCK HARTLAND POMFRET HARTFORD 1 in = 0.75 milesStick Diagram Hartland Four Corners --- Town Boundary - - - Village/UC Boundaries – – District Boundaries - State/Town Highway Change – – Divided Highway Limits --- Ghost Section Boundary ---- FAU Limits Streams Town Center Primary Structures Secondary Structures Stations (Feet) +++++ Railroad Crossings Divided State Highway State Highway Divided Class 1 Town Highway Class 1 Town Highway 7500 7830 8830 Scale: 1 INCH = 2000 FEET Travellane Roadway **Road Widths** Lane Count Subbase Curves -5.5A -3.3A -6.6A Grades +8.8 +6.7A +7.8A+5.7 **Historic Projects** 1986: HMA 2616 1982: HMA 2253 1979: Unknown 1932: ST 1933: ST 1941: ST 66 1942: ST 66 1953: S 63(1) District 4 - Windsor Garage **Maintenance Garage Traffic Counters Functional Class**

## **DESCRIPTION BLOCK**

Bridge **12**: Culvert - 1953

Under Clearance: 5.5'

Facility Carried: VT12 Bridge Type: R.C. PIPE

Maintenance: State

Under Clearance: 5.0'

Facility Carried: VT12

Maintenance: State

Bridge Type: R.C. PIPE

Bridge 13: Culvert - 1953

Length: 7'

Length: 7'

Structure No. 300153001214091

Features Intersected: BROOK

Structure No. 300153001314091

Features Intersected: CATTLE PASS

**ROUTE** 

VT-12

ETE mileage:

0.394 to 9.394

Bridge 2: Stringer/multi-beam or girder - 1931 Structure No. 200153000214092 Length: 44' Width: 27.9' Weight Limit: 20 Facility Carried: VT 00012 ML Bridge Type: ROLLED BEAM Features Intersected: LULLS BROOK Surface: Bituminous Maintenance/Ownership: State

Bridge 3: Stringer/multi-beam or girder - 1936 Structure No. 200153000314092 Length: 69' Width: 19.9' Facility Carried: VT 00012 ML Bridge Type: ROLLED BEAM

Features Intersected: LULLS BROOK
Surface: Bituminous
Maintenance/Ownership: State

Bridge 4:
Slab - 1954
Structure No. 200153000414092
Length: 25'
Width: 30.1'
Facility Carried: VT 00012 ML
Bridge Type: CONCRETE SLAB
Features Intersected: ALDER MEADOW BROOK
Surface: Bituminous

Maintenance/Ownership: State

Culvert 5:
Culvert - 1949
Structure No. 300153000514091
Length: 10'
Under Clearance: 2.5'
Facility Carried: VT12
Bridge Type: TWIN ACCGMP
Features Intersected: BROOK

Maintenance: State

Culvert 5A:
Culvert - 1919
Structure No. 300153005A14091
Length: 6'
Under Clearance: 6.0'
Facility Carried: VT12
Bridge Type: ACCGMP
Features Intersected: BROOK
Maintenance: State

Culvert 6:
Culvert - 1919
Structure No. 300153000614091
Length: 6'
Under Clearance: 5.5'
Facility Carried: VT12
Bridge Type: ACCGMP
Features Intersected: BROOK
Maintenance: State

Culvert 8:
Culvert - 1953
Structure No. 300153000814091
Length: 7'
Under Clearance: 6.0'
Facility Carried: VT12
Bridge Type: R.C. PIPE
Features Intersected: BROOK
Maintenance: State

Culvert 9:
Culvert - 1953
Structure No. 300153000914091
Length: 8'
Under Clearance: 5.0'
Facility Carried: VT12
Bridge Type: CGMPPA
Features Intersected: BROOK
Maintenance: State

Culvert 10:
Culvert - 1953
Structure No. 300153001014091
Length: 7'
Under Clearance: 5.5'
Facility Carried: VT12
Bridge Type: R.C. PIPE
Features Intersected: BROOK

Maintenance: State

Culvert 11:
Culvert - 1953
Structure No. 300153001114091
Length: 7'
Under Clearance: 3.0'
Facility Carried: VT12
Bridge Type: R.C. PIPE
Features Intersected: BROOK
Maintenance: State

Speed Zone

**AADT Counts** 

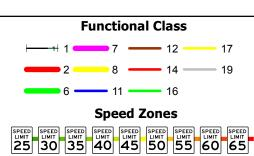
**Crash Locations** 2010

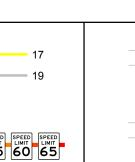
2009

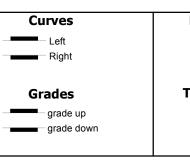
2008

2012

2008



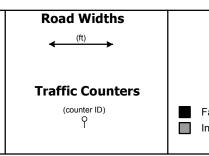




2800

2400

2600



SPEED LIMIT 35

AADI						
(count)						
Crash Locations						
	Fatal Injury		Property Damage Only Unknown Crash Type			

Mileage by Functional Class By Sheet							
L53	7 - Rural - Major Collector		7.705				
		Total Mileage:	9.000 mi	-			

1200

1300

1400

1400

1400

Mileage by Town By Sheet
HARTLAND - V012-1409 9.0 of 9.268 Ghost Section - US-5 (0.000 to 1.562) 1.563
Total Mileage: 9.0 mi

9.268	DISTRICT	TOWN	Date: 05/22/14
: 9.0 mi	4	HARTLAND	1 of 2 TWN mileage: 0.0 to 9.0