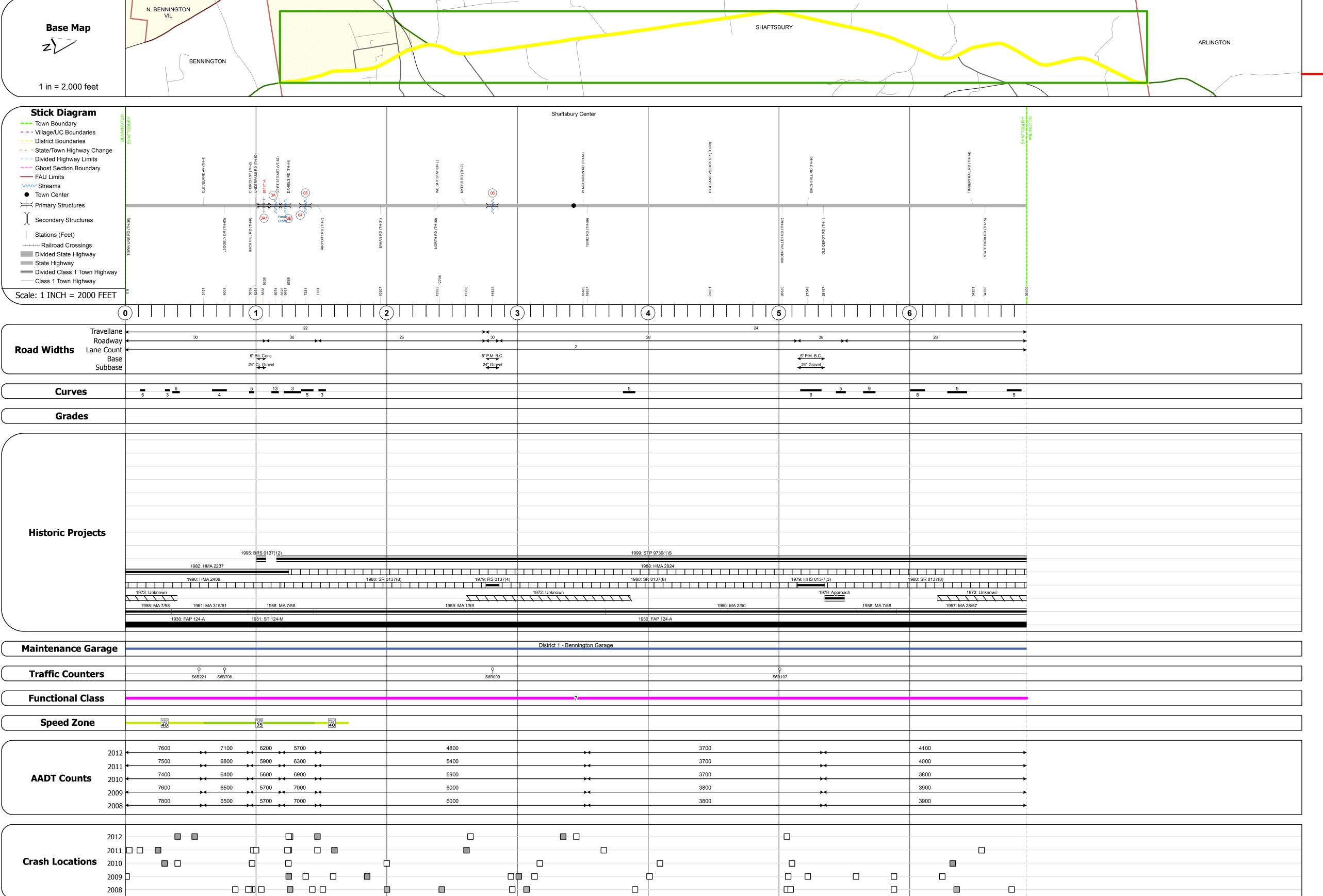
## **Route Log Progress Chart**

**DRAFT** Please Note: Errors and Omissions May Exist. Contact the VTrans Mapping Unit with questions or concerns.

**DISTRICT ROUTE TOWN** VT-7A **SHAFTSBURY** 



DESC	RTPT	TON	ΒI	OCK

Culvert 3A: Culvert - 1995 Structure No. 200137003A02132 Length: 23' Under Clearance: 11.75' Facility Carried: VT 0007A ALT Bridge Type: MULTI PLATE ARCH Features Intersected: VT 7A OVER TH 59 Maintenance/Ownership: State

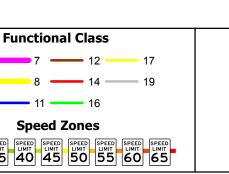
Culvert 3A1: Culvert - 1995 Structure No. 20013703A102132 Length: 36' Under Clearance: 22.83' Facility Carried: VT 0007A ALT Bridge Type: MULTI PLATE ARCH Features Intersected: VT 7A OVER VT RR Maintenance/Ownership: State


Bridge <mark>3B</mark>: Slab - 1931 Structure No. 300137003B02131 Length: 19' Width: 34.5' Under Clearance: 5.0' Facility Carried: VT7A Bridge Type: CONCRETE SLAB Features Intersected: BROOK Surface: Bituminous Maintenance: State

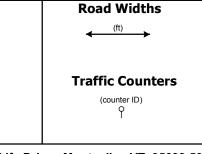
Bridge 4: Slab - 1931 Structure No. 300137000402131 Length: 14' Width: 35.4' Under Clearance: 3.0' Facility Carried: VT7A Bridge Type: CONCRETE SLAB Features Intersected: BROOK Surface: Bituminous Maintenance: State

Culvert 5: Culvert - 1931 Structure No. 300137000502131 Under Clearance: 3.0' Facility Carried: VT7A Bridge Type: R C BOX WID SLAB Features Intersected: PARAN CREEK Maintenance: State

Culvert 6: Culvert - 1978 Structure No. 300137000602131 Under Clearance: 6.0' Facility Carried: VT7A Bridge Type: CGMPPA
Features Intersected: PARAN CREEK Maintenance: State







**ROUTE** 

VT-7A

ETE mileage: