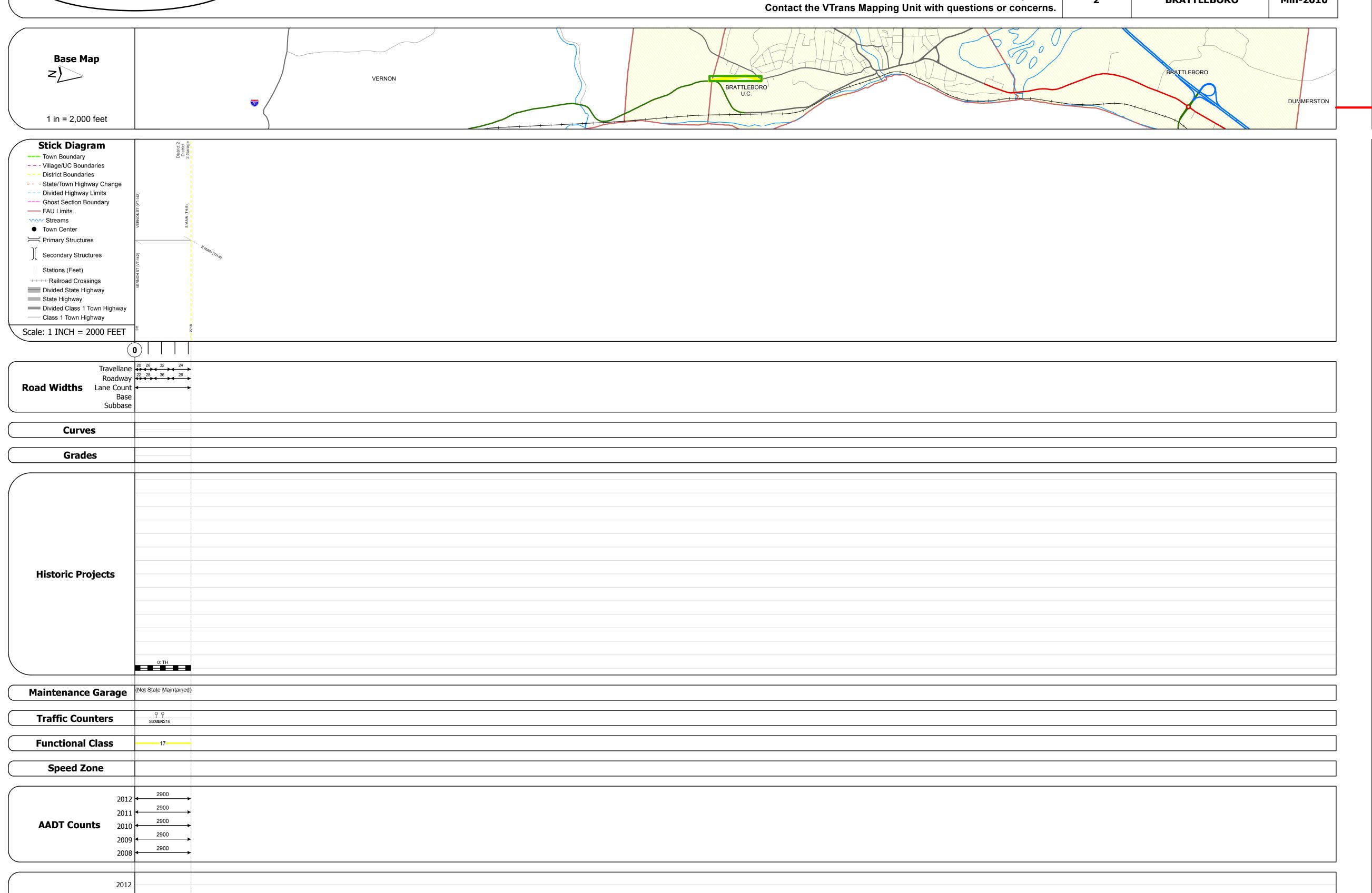
Route Log Progress Chart

Please Note: Errors and Omissions May Exist.

DRAFT

DISTRICT TOWN ROUTE

BRATTLEBORO Min-2010

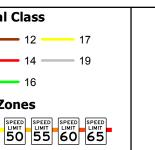


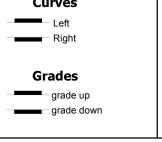
Histo	ric Projects		Functional Class
Retreatment	Bituminous	Gravel	├── ⁺ 1 <mark>───</mark> 7
Resurface	Concrete	Surface Treated	2 8 — 14 — 19
Unknown	Bituminous Macadam	Gravel	2 0 14 19
Bituminous Mix	Cold Plane and	Plant Mix	6 — 11 — 16
Skinny Mix	Bituminous	Reclaimed Base and Bituminous	Speed Zones
Etetetet Bituminous Seal	Concrete	Concrete	SPEED
	Concrete		

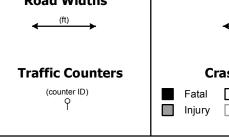
Crash Locations 2010

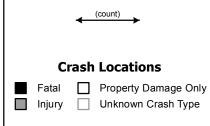
2008


Functional Class
→ 1 1 → 7 → 12 → 17
2 8 — 14 — 19
6 —— 11 —— 16
Speed Zones
SPEED

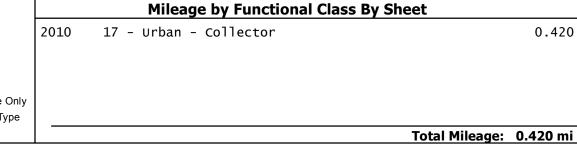












Mileage by Town By Sheet 0.420 BRATTLEBORO - S20101302 0.42 of 0.42

TOWN DISTRICT Date: 05/21/14 Min-2010 1 of 1 **BRATTLEBORO** TWN mileage: 0.0 to 0.42

ROUTE

ETE mileage: 0.0 to 0.42

DESCRIPTION BLOCK