

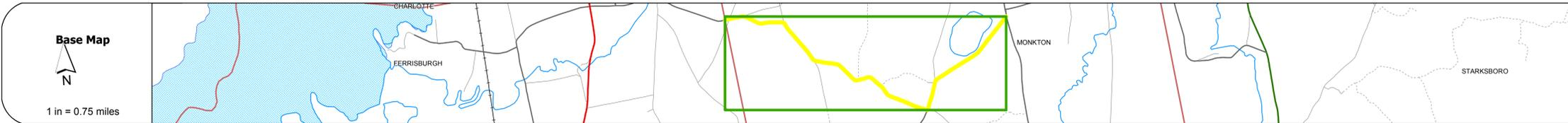
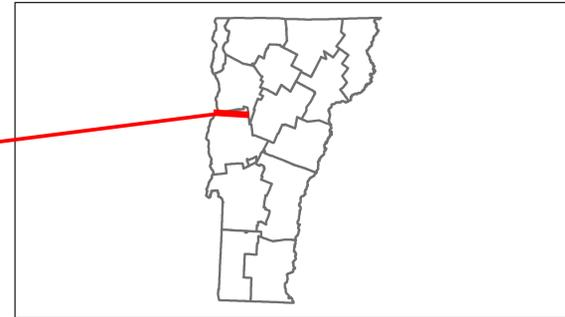


Route Log Progress Chart

DRAFT

Please Note: Errors and Omissions May Exist.
Contact the VTrans Mapping Unit with questions or concerns.

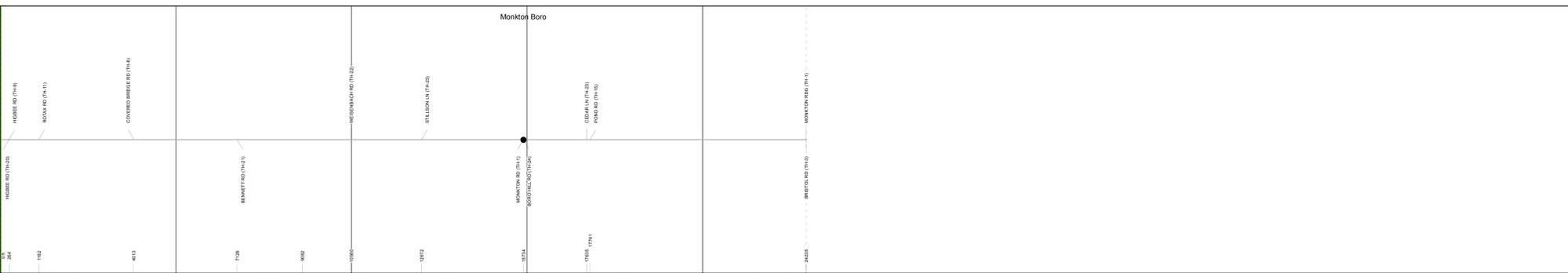
DISTRICT	TOWN	ROUTE
5	MONKTON	Maj-0198



Stick Diagram

- Town Boundary
- Village/UC Boundaries
- District Boundaries
- State/Town Highway Change
- Divided Highway Limits
- Ghost Section Boundary
- FAU Limits
- Streams
- Town Center
- Primary Structures
- Secondary Structures
- Stations (Feet)
- Railroad Crossings
- Divided State Highway
- State Highway
- Divided Class 1 Town Highway
- Class 1 Town Highway

Scale: 1 INCH = 2000 FEET



Road Widths	Travellane	22	24
Roadway	22	24	
Lane Count			
Base			
Subbase			

Curves	
---------------	--

Grades	
---------------	--

Historic Projects	
--------------------------	--

Maintenance Garage	(Not State Maintained)
---------------------------	------------------------

Traffic Counters	96A324	96A327
-------------------------	--------	--------

Functional Class	7
-------------------------	---

Speed Zone	
-------------------	--

AADT Counts	2012	610	1900
	2011	600	1900
	2010	630	2100
	2009	660	2200
	2008	690	2400

Crash Locations	2012			
	2011			
	2010			
	2009			
	2008			

DESCRIPTION BLOCK

Historic Projects Retirement, Resurface, Unknown, Bituminous Mix, Skimny Mix, Bituminous Seal, Bituminous, Concrete, Gravel, Surface Treated Gravel, Plant Mix, Reclaimed Base and Bituminous Concrete, Concrete	Functional Class 1, 2, 6, 7, 8, 11, 12, 14, 16, 17, 19	Curves Left, Right	Road Widths (ft)	Traffic Counters (counter ID)	AADT (count)	Mileage by Functional Class By Sheet 0198 7 - Rural - Major collector 4.590	Mileage by Town By Sheet MONKTON - S01980112 4.59 of 4.59	DISTRICT 5	TOWN MONKTON	Date: 05/21/14	ROUTE Maj-0198 ETE mileage: 1.72 to 6.31
						Crash Locations Fatal, Injury, Property Damage Only, Unknown Crash Type	Total Mileage: 4.590 mi				