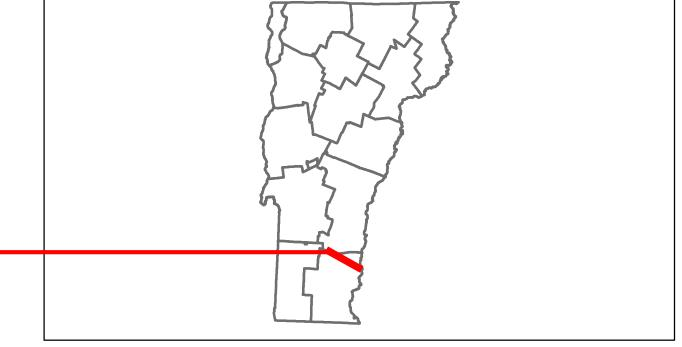
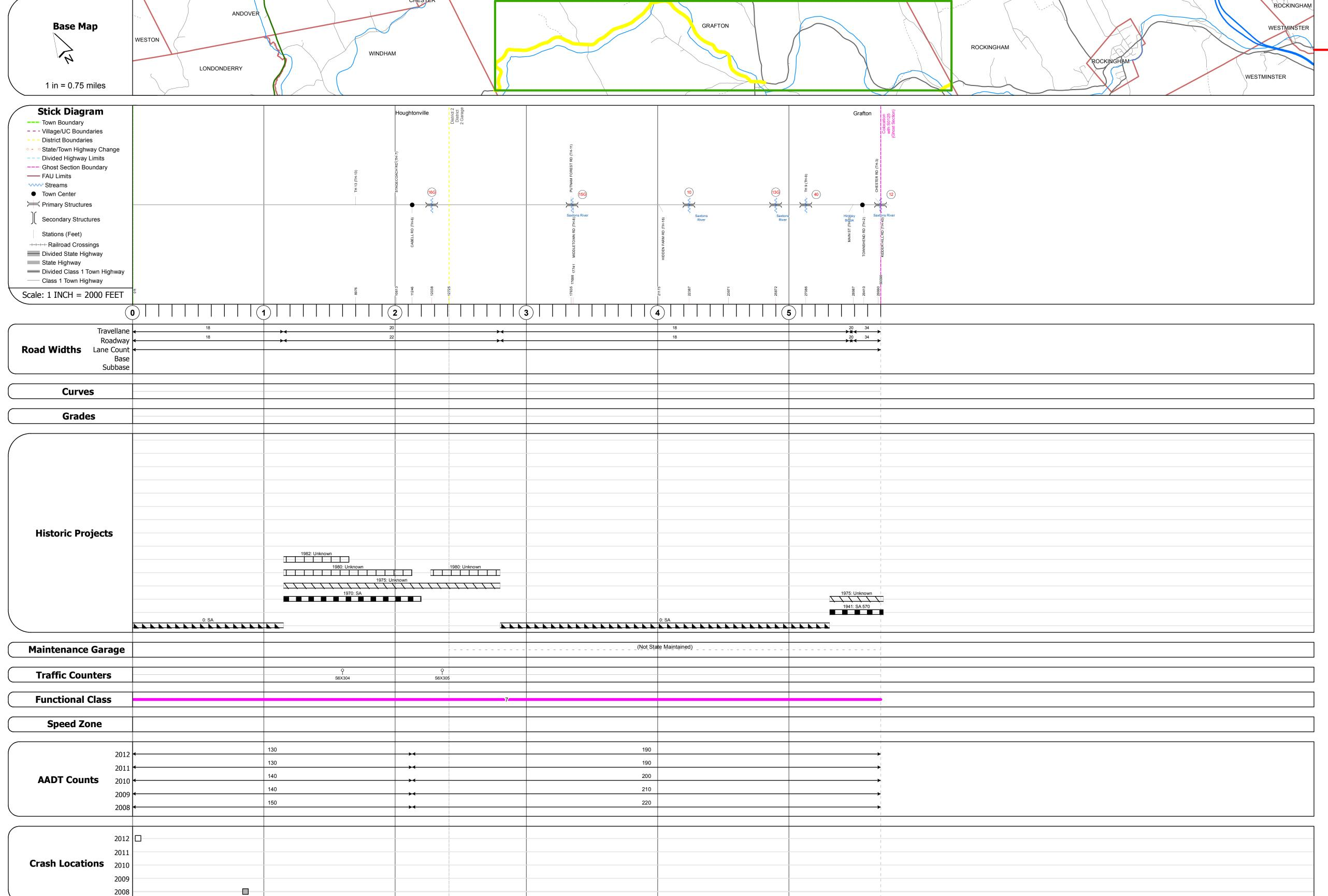


Route Log Progress Chart

DRAFT Please Note: Errors and Omissions May Exist. Contact the VTrans Mapping Unit with questions or concerns.

DISTRICT ROUTE TOWN GRAFTON Maj-0126





Bridge 16G: Stringer/multi-beam or girder - 1941 Structure No. 200126016G13062 Length: 98' Width: 27.2' Facility Carried: TR 01 FAS 126 Bridge Type: ROLLED BEAM Features Intersected: SAXTONS RIVER Surface: Bituminous Maintenance/Ownership: Town

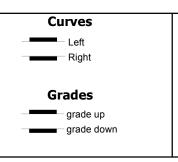
Bridge 15G: Stringer/multi-beam or girder - 1939 Structure No. 200126015G13062 Length: 99' Width: 22.2' Facility Carried: TR 01 FAS 126 Bridge Type: ROLLED BEAM Features Intersected: SAXTONS RIVER Surface: Bituminous Maintenance/Ownership: Town

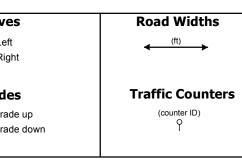
Bridge <mark>10</mark>: Slab - 1977 Structure No. 200126001013062 Length: 52' Width: 26.6' Facility Carried: TR 01 FAS 126
Bridge Type: PRECAST CONC BOXBEAM Features Intersected: SAXTONS RIVER Surface: Bituminous Maintenance/Ownership: Town

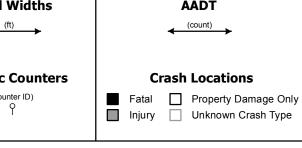
Bridge 13G: Stringer/multi-beam or girder - 1939 Structure No. 200126013G13062 Length: 74' Width: 22.1' Facility Carried: TR 01 FAS 126 Bridge Type: ROLLED BEAM Features Intersected: SAXTONS RIVER Surface: Bituminous Maintenance/Ownership: Town

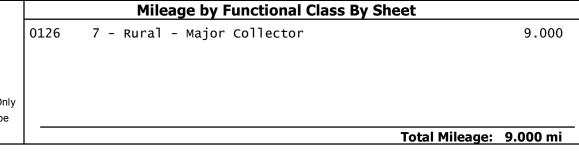
Bridge 40: Slab - 2011 Structure No. 101306004013061 Length: 44' Width: 14.4' Facility Carried: C3009 Bridge Type: PRESTRESSED SLAB Features Intersected: SAXTONS RIVER Maintenance/Ownership: Town

Bridge 12: Stringer/multi-beam or girder - 1939 Structure No. 200126001213062 Width: 23.9' Facility Carried: TR 01 FAS 126
Bridge Type: ROLLED BEAM
Features Intersected: SAXTONS RIVER Surface: Bituminous Maintenance/Ownership: Town









ROUTE

Maj-0126

ETE mileage:

2.41 to 11.41