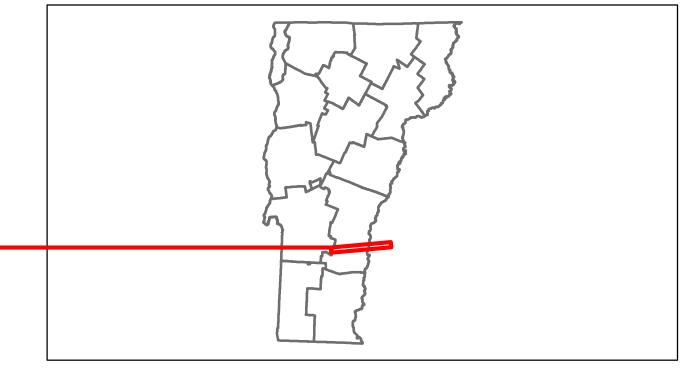
## **Route Log Progress Chart**


Please Note: Errors and Omissions May Exist. Contact the VTrans Mapping Unit with questions or concerns.

**DRAFT** 

**DISTRICT ROUTE TOWN** WEATHERSFIELD VT-131



**DESCRIPTION BLOCK** 



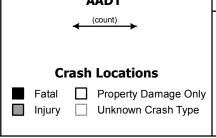
Traffic Counters		
Traffic Counters		
<b>Functional Class</b>		
Speed Zone		
	2012	
	2011	
<b>AADT Counts</b>	2010	1 1
	2009	1 1
	2008	
	2012	
Crash Locations	2011	
<b>Crash Locations</b>	2010	

	-	Histo	ric Projects		
ĺ	Retreatment		Bituminous	Gravel	
	Resurface		Concrete	Surface Treated	
	Unknown			Bituminous	 Gravel
	Bituminous Mix		Macadam	Plant Mix	
	Skinny Mix		Cold Plane and Bituminous	Reclaimed Base and Bituminous	
1	Bituminous Seal		Concrete	 Concrete	

2008

**Maintenance Garage** 

	Functional Class								
	<b>—</b>	1	1 💳	<del></del>	_	<del></del> 1	2 -		17
		_	2	<del>-</del> 8	· —	<del></del> 1	14 —		19
		_	6 —	<del></del> 1	1 —	<del></del> 1	16		
Speed Zones									
	SPEED LIMIT	SPEED LIMIT	SPEED LIMIT	SPEED LIMIT 40	SPEED LIMIT	SPEED LIMIT	SPEED LIMIT	SPEED LIMIT	SP LI



## Mileage by Functional Class By Sheet 018-1 2 - Rural - Principal Arterial 0146 7 - Rural - Major Collector

	0.502 8.145	WEATHE
l Milaneau	0.647:	
al Mileage:	8.04/ MI	

Mileage by Town By Sheet IERSFIELD - V131-1420W 0.083 of 0.083