State Highway

--- Town Boundary – – District Boundaries

Divided Class 1 Town Highway

- State/Town Highway Change

Grades

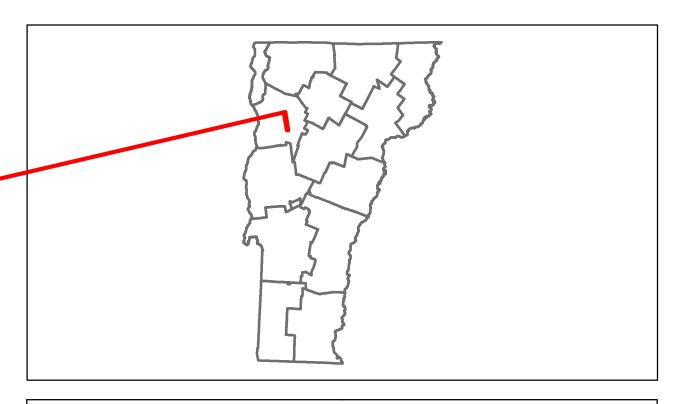
——— Class 1 Town Highway

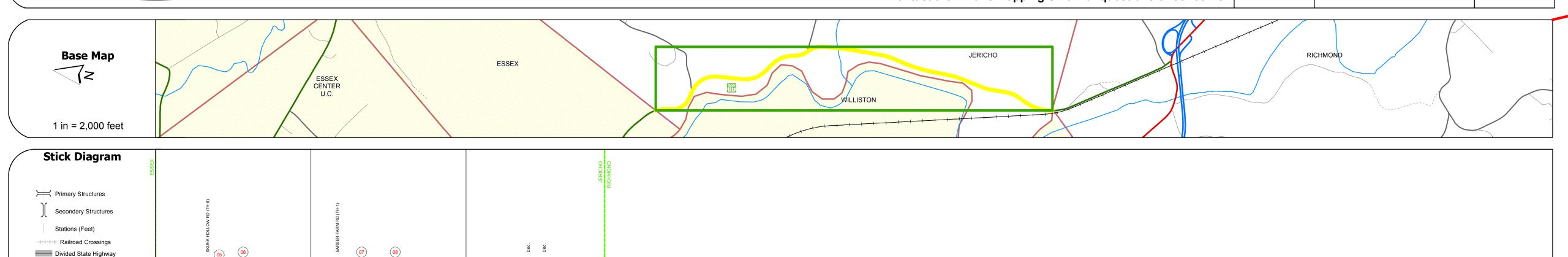
--- Divided Highway Limits

## **Route Log Progress Chart**

**DRAFT** Please Note: Errors and Omissions May Exist. Contact the VTrans Mapping Unit with questions or concerns.

**DISTRICT TOWN ROUTE JERICHO** VT-117





Ghost Section Boundary		
>>>> Streams		
Scale:1in = 2000 FEET	11606 1757 1757 1757 1757 1750 1750 1750 1750	
Travellane	22 20 22	20
Roadway		24
Road Widths Lane Count	2	
Base		
Subbase	18" Gravel	
Curves	6 7 6 8 3 3	3 4 5

Historic Projects			
		1995: STP 9472(1)S	
	<del>                                     </del>	1985: RS 0224(3)	
		4000; PDC 0224(2)	
		1900. DR3 0/224(2)	
		1980: BRS 0224(2)  1978: Unknown	
		1972: Unknown	
		1957: S 30(3)	

		1957: S 30(3)	
Maintenance Garage		District 5 - Colchester Garage	
Traffic Counters		S6D381	
Functional Class		6	
Speed Zone			
2012		5200	-
2011 <b>AADT Counts</b> 2010	4000	4900 4500	<b></b>
2009	5100	4700 4800	
2000			
2012 2011			
Crash Locations 2010			
2008			

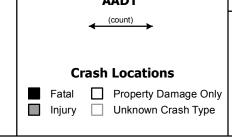
## **DESCRIPTION BLOCK**

Culvert 5: Culvert - 1957 Structure No. 300224000504091 Length: 10' Under Clearance: 11.0' Facility Carried: VT117 Bridge Type: MULTIPLATE PIPE Features Intersected: BROOK Maintenance: State

Culvert 6: Culvert - 1957 Structure No. 300224000604091 Length: 6' Under Clearance: 6.0' Facility Carried: VT117 Bridge Type: CGMP Features Intersected: BROOK Maintenance: State

Bridge 7: Stringer/multi-beam or girder - 1979 Structure No. 200224000704092 Length: 66' Width: 40.0' Facility Carried: VT 00117 ML Bridge Type: ROLLED BEAM Features Intersected: MILL BROOK Surface: Bituminous Maintenance/Ownership: State

Culvert 8: Culvert - 1957 Structure No. 300224000804091 Length: 6' Under Clearance: 6.0' Facility Carried: VT117 Bridge Type: CGMPP Features Intersected: BROOK Maintenance: State



	Mileage by Functional Class By Sheet					
	035-1	6 - Rural - Minor Arterial		2.893		
			Total Mileage:	2 803 mi		
۷			Total Pilleage.	2.093 1111		

Mileage by Town By Sheet		
JERICHO - V117-0409	2.893 of 2.893	DISTRICT
	Total Mileage: 2.893 mi	5
1	Total Mileage: 2.893 mi	

**ROUTE** 

VT-117

ETE mileage: