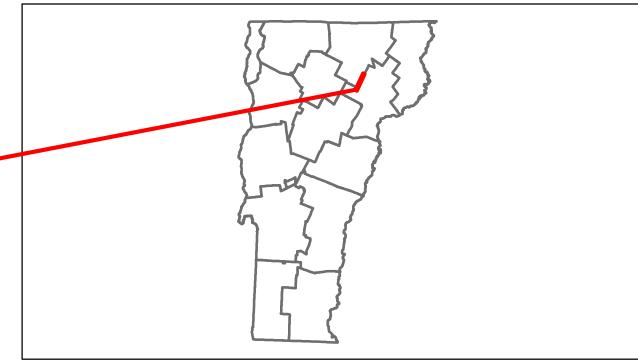
Route Log Progress Chart

Please Note: Errors and Omissions May Exist.

DRAFT

DISTRICT ROUTE TOWN VT-16 GREENSBORO



DESCRIPTION BLOCK

Culvert 4: Culvert - 1952 Structure No. 300037000410091 Length: 6' Under Clearance: 5.0' Facility Carried: VT16 Bridge Type: ACCGMP Features Intersected: CATTLE PASS Maintenance: State

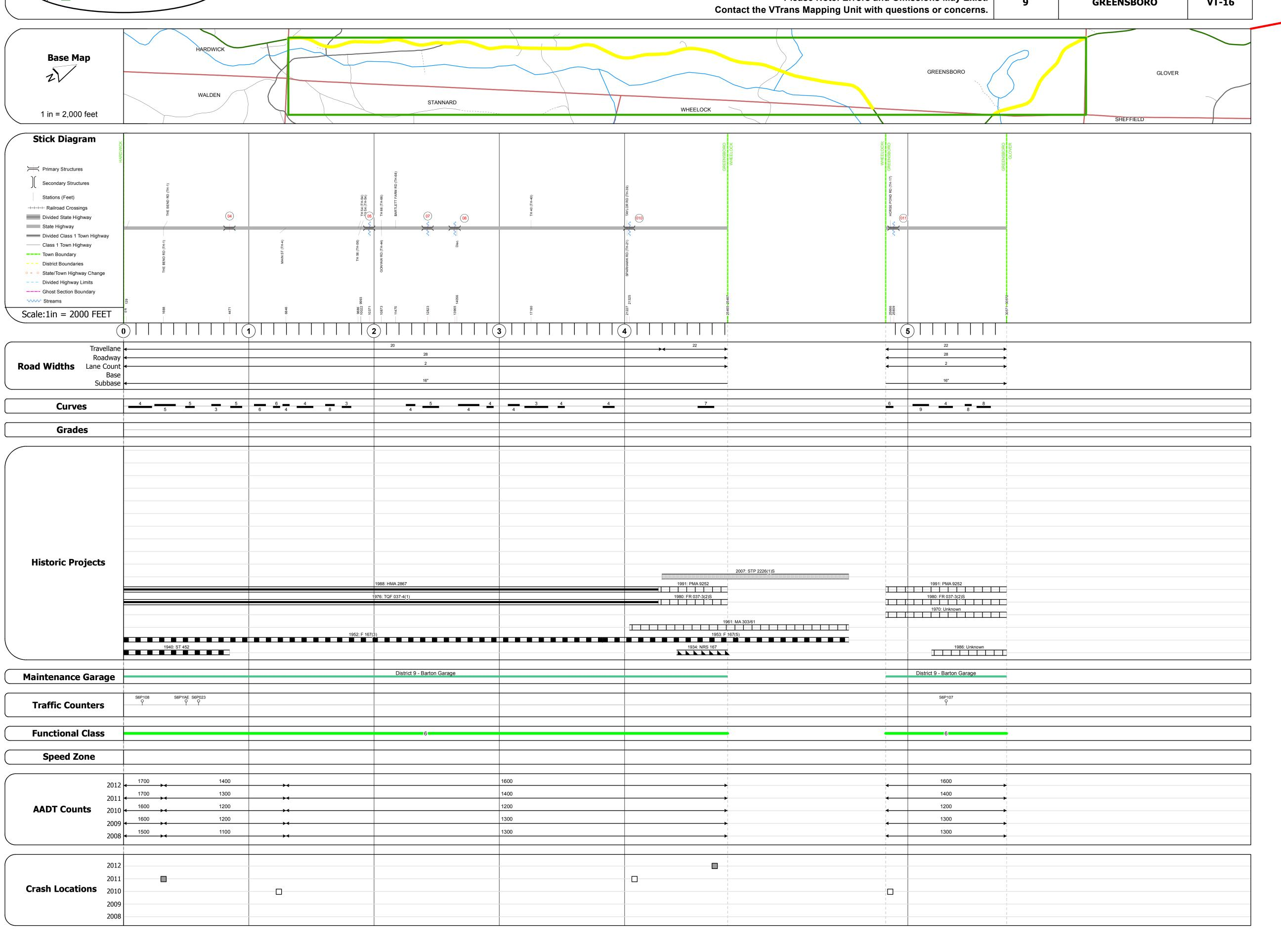
Culvert 5: Culvert - 1952 Structure No. 300037000510091 Length: 7' Under Clearance: 6.0' Facility Carried: VT16 Bridge Type: R.C. PIPE Features Intersected: BROOK Maintenance: State

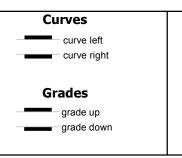
Culvert 7: Culvert - 1952 Structure No. 300037000710091 Length: 7' Under Clearance: 6.0' Facility Carried: VT16 Bridge Type: R.C. PIPE Features Intersected: BROOK Maintenance: State

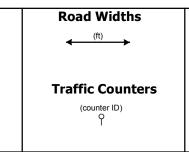
Culvert 8: Culvert - 1952 Structure No. 300037000810091 Length: 6' Under Clearance: 5.0' Facility Carried: VT16 Bridge Type: ACCGMP Features Intersected: CATTLE PASS Maintenance: State

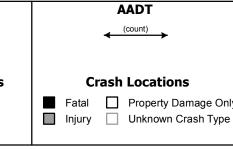
Culvert 10: Culvert - 1953 Structure No. 300037001010091 Length: 18' Under Clearance: 9.0' Facility Carried: VT16 Bridge Type: MULTI PLATE ARCH Features Intersected: SAWMILL BROOK

Culvert 11: Culvert - 1953 Structure No. 300037001110091 Length: 6' Under Clearance: 4.0' Facility Carried: VT16 Bridge Type: ACCGMP
Features Intersected: HORSE POND OUTLET Maintenance: State









	Mileage by Functional Class By Sheet					
	037-3	6 - Rural - Minor Arterial				
e Only						
Туре		Total Milea	age:	5.7		

	Mileage by Town By Sheet		
5.790	GREENSBORO - V016-1009	5.79 of 5.79	
5.790 mi		Total Mileage: E 70 mi	
3./90 MI	1	Total Mileage: 5.79 mi	

ROUTE

VT-16

ETE mileage: 4.42 to 11.471