VITANS Working to Get You There Vermont Agency of Transportation

Travellane Roadway

Base Map

Route Log Progress Chart

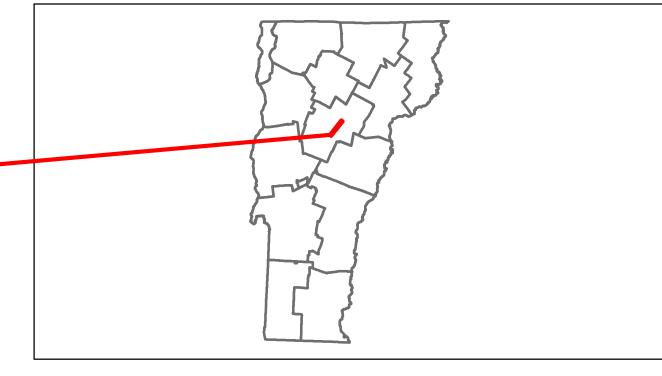
BERLIN

Please Note: Errors and Omissions May Exist.
Contact the VTrans Mapping Unit with questions or concerns.

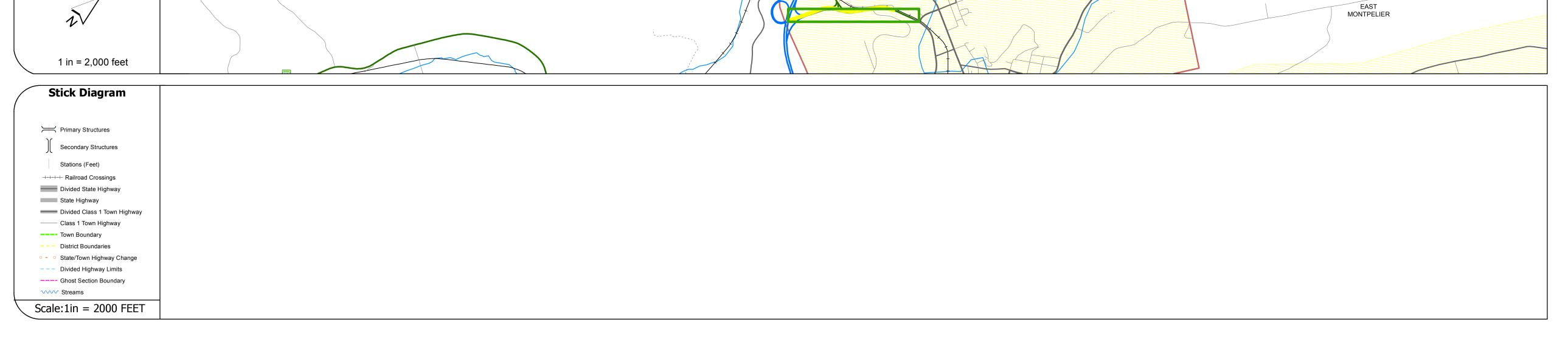
MONTPELIER


DISTRICT TOWN ROUTE

6 MONTPELIER NSH-9390



DESCRIPTION BLOCK





	1960: I 89-2(3) C/1 1960: SP U 028-2(2)
Maintenance Garage	
Traffic Counters	
Functional Class	
Speed Zone	
2012	
2011 – AADT Counts 2010 –	
2009 2008	
2012	
Crash Locations 2011 2010	
2009 – 2008 –	

Historic Projects	Functional Class	Curves	Road Widths	AADT	Mileage by Functional Class By Sheet		Mileage by Town By Sheet				
Retreatment Resurface Bituminous Concrete Bituminous Gravel Surface Treated Gravel	7 — 12 — 17 — 2 — 8 — 14 — 19	curve left	← (ft)	(count)	028-2 12 - Urban - Principal Arterial - Other Freeway 0	890 MONTPELIER	- \$93901211w 0.727 of 0.727	DISTRICT	TOWN	Date: 11/15/13	ROUTE
Bituminous Mix Cold Plane and	6 — 11 — 16	Grades	Traffic Counters	Crash Locations						1 of 1	NSH-9390
Skinny Mix Bituminous Concrete Reclaimed Base and Bituminous Concrete	Speed Zones Speed	─ ─── grade up ─ ── grade down	(counter ID)	Fatal Property Damage Only Injury Unknown Crash Type	,			6	MONTPELIER	1 of 1 TWN mileage:	ETE mileage: 0.0 to 0.727
Concrete	25 30 35 40 45 50 55 60 65				Total Mileage: 0.89	mi	Total Mileage: 0 727 mi			0.0 to 0.727	