VITANS Working to Get You There Vermont Agency of Transportation

Subbase

2008

Curves

POWNAL

Base Map

>

Route Log Progress Chart

Please Note: Errors and Omissions May Exist.
Contact the VTrans Mapping Unit with questions or concerns.

BENNINGTON

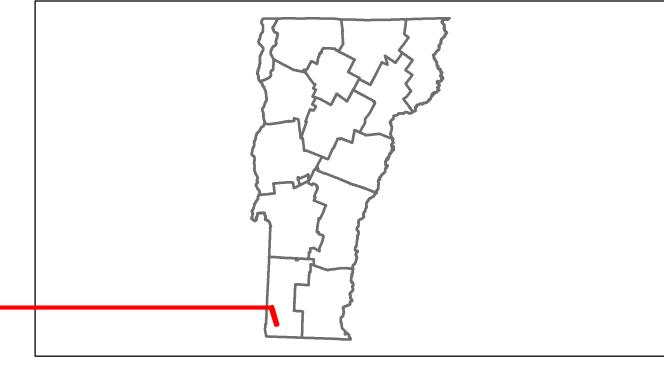
DRAFT

N. BENNINGTON VIL

DISTRICT TOWN ROUTE

1 BENNINGTON Min-1030

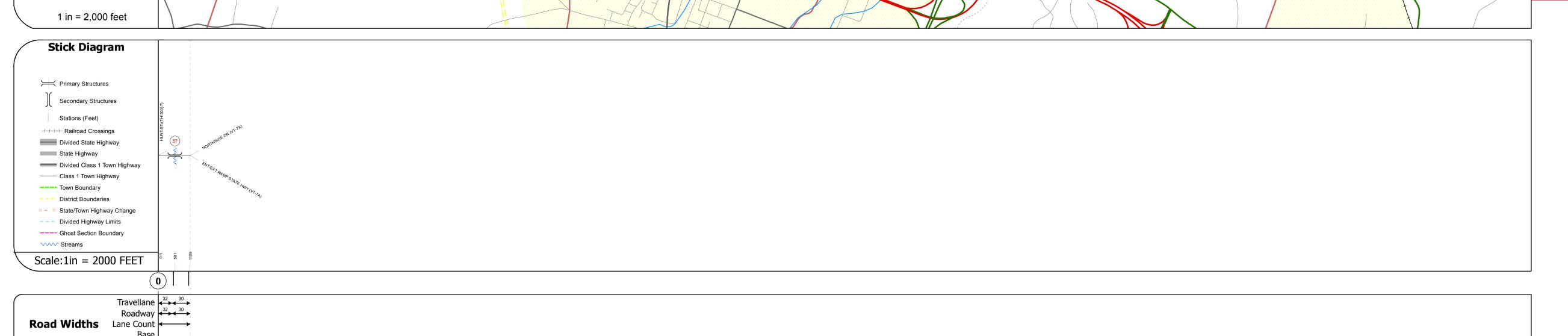
SHAFTSBURY




DESCRIPTION BLOCK

Bridge 57:
Stringer/multi-beam or girder - 1938
Structure No. 201030005702022
Length: 252'
Width: 35.5'
Facility Carried: CITY HUNT
Bridge Type: 3 SPAN STEEL BEAM
Features Intersected: ROARING BRANCH

Surface: Bituminous Maintenance/Ownership: City/Municipal





Historic Projects	Functional Class	Curves	Road Widths	AADT	Mileage by Functional Class By Sheet		Mileage by Town By Sheet					
Retreatment Resurface Bituminous Concrete Surface Treated Gravel Unknown Macadam	7 — 12 — 17 — 2 — 8 — 14 — 19	curve left	← (ft)	(count)	1030 16 - Urban - Minor Arterial	0.210	BENNINGTON - S10300202	0.21 of 0.21	DISTRICT	TOWN	Date: 11/15/13	ROUTE
Bituminous Mix Skinny Mix Bituminous Seal Macadam Cold Plane and Bituminous Concrete Plant Mix Reclaimed Base and Bituminous Concrete Concrete	6 —— 11 —— 16 Speed Zones SPEED SP	Grades grade up grade down	Traffic Counters (counter ID)	Crash Locations ■ Fatal □ Property Damage Only □ Injury □ Unknown Crash Type	y				1	BENNINGTON	1 of 1 TWN mileage:	Min-1030 ETE mileage: 0.0 to 0.21
Concrete	25 30 35 40 45 50 55 60 65				Tota	al Mileage: 0 210 mi		Total Mileage: 0.21 mi			0.0 to 0.21	