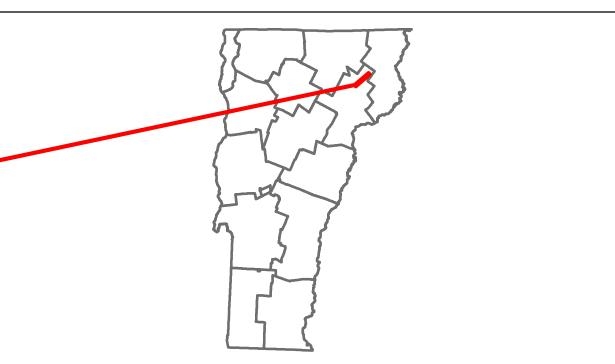
Route Log Progress Chart

DRAFT Please Note: Errors and Omissions May Exist. Contact the VTrans Mapping Unit with questions or concerns.

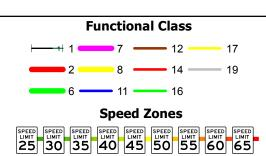
DISTRICT TOWN ROUTE BURKE Min-0778

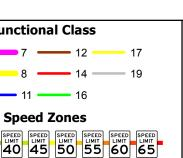


			Contact the VTrans Mapping Unit with questions or concerns.	
1 in = 2,000 feet		SUTTON	BURKE	
Stick Diagram			W X	
Primary Structures Secondary Structures Stations (Feet) HHH Railroad Crossings Divided State Highway State Highway Divided Class 1 Town Highway Class 1 Town Highway Town Boundary District Boundaries State/Town Highway Change Divided Highway Limits Ghost Section Boundary	OLD FARM RD (TH-28)	SUGARHOUSE RD (TH-29) TH 12 (TH-12)		
>>>> Streams	± 2 29	88 82		
Scale:1in = 2000 FEET		1) 20		
Travellane		1)		
Road Widths Lane Count Base Subbase				
Curves				
Grades				
Cidas				
Historic Projects				
Maintenance Garage		(Not_State Maintained)		
	S6CZEC	S6C301		
Traffic Counters				
Functional Class		8		
Speed Zone				
2012				
2011				
2009				
2008				
2012				
Crash Locations 2011				
2009				
2008				

DESCRIPTION BLOCK	

1	Historic Projects					
	Retreatment	Bituminous	Gravel			
1	Resurface	Concrete	Surface Treated			
1	Unknown	Bituminous	Gravel			
1	Bituminous Mix	Macadam	Plant Mix			
	Skinny Mix	Cold Plane and Bituminous	Reclaimed Base and Bituminous			
1		Concrete	Concrete			





	Mileage by Town By Sl	neet
380	BURKE - S07780302	2.38 of 2.38
0 mi		Total Mileage: 2.38 mi

DISTRICT