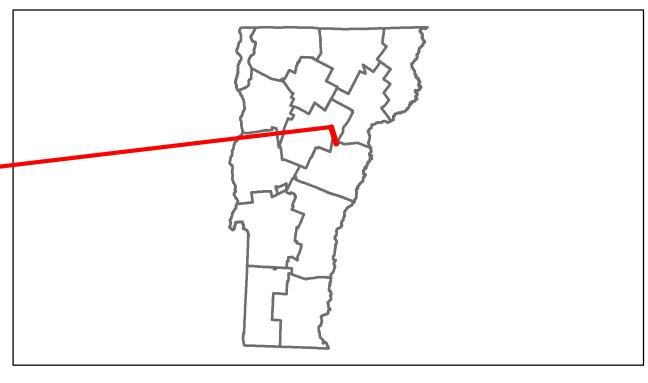


Route Log Progress Chart

Please Note: Errors and Omissions May Exist.
Contact the VTrans Mapping Unit with questions or concerns.

DISTRICT TOWN ROUTE

6 PLAINFIELD Min-0696



MONTPELIER PLAINFIELD Base Map ORANGE MARSHFIELD 1 in = 2,000 feetStick Diagram Primary Structures Secondary Structures Stations (Feet) +++++ Railroad Crossings 12 (24) Divided State Highway State Highway Divided Class 1 Town Highway Class 1 Town Highway --- Town Boundary – – District Boundaries - O State/Town Highway Change Divided Highway Limits ---- Ghost Section Boundary >>>> Streams 2904 Scale:1in = 2000 FEETTravellane Roadway Road Widths Lane Count Subbase Curves Grades **Historic Projects Maintenance Garage Traffic Counters Functional Class** Speed Zone **AADT Counts Crash Locations** 2010 2009

DESCRIPTION BLOCK	
--------------------------	--

Bridge 25:
Tee Beam - 1925
Structure No. 101214002512141
Length: 28'
Width: 17.8'
Facility Carried: C2002
Bridge Type: CONCRETE T-BEAM
Features Intersected: GREAT BROOK
Surface: Gravel
Maintenance/Ownership: Town

Bridge 12:
Slab - 1991
Structure No. 101214001212141
Length: 28'
Width: 25.2'
Facility Carried: C2002
Bridge Type: CONCRETE SLAB
Features Intersected: GREAT BROOK
Surface: Gravel
Maintenance/Ownership: Town

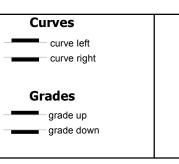
Bridge 24:
Tee Beam - 1929
Structure No. 101214002412141
Length: 28'
Width: 21.7'
Facility Carried: C2002
Bridge Type: CONCRETE T-BEAM
Features Intersected: GREAT BROOK
Surface: Gravel
Maintenance/Ownership: Town

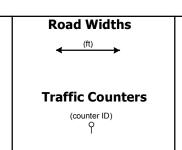
Bridge 23:
Slab - 1991
Structure No. 101214002312141
Length: 51'
Width: 25.6'
Facility Carried: C2002
Bridge Type: PRESTRESS CONC SLAB
Features Intersected: GREAT BROOK
Surface: Bituminous
Maintenance/Ownership: Town

Bridge 22:
Tee Beam - 1929
Structure No. 101214002212141
Length: 44'
Width: 20.1'
Facility Carried: C2002
Bridge Type: CONCRETE T-BEAM
Features Intersected: GREAT BROOK
Surface: Bituminous
Maintenance/Ownership: Town

Bridge 21:
Tee Beam - 1920
Structure No. 101214002112141
Length: 28'
Width: 20.2'
Facility Carried: C2002
Bridge Type: CONCRETE T-BEAM
Features Intersected: GREAT BROOK
Surface: Bituminous
Maintenance/Ownership: Town

2008





	AADT <u>(count)</u> →		
	Cı	rash	Locations
	Fatal		Property Damage Only
	Injury		Unknown Crash Type

	Mileage by Functional Class By Sheet	
06	96 8 - Rural - Minor Collector	5.0
	Total Mileage:	5.040

	Mileage by Town By Sheet			
5.040	PLAINFIELD - S06961214	5.04 of 5.04		
.040 mi		Total Mileage: 5.04 mi		