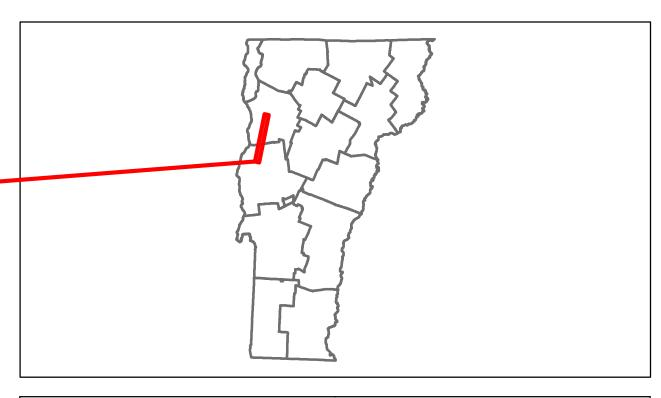
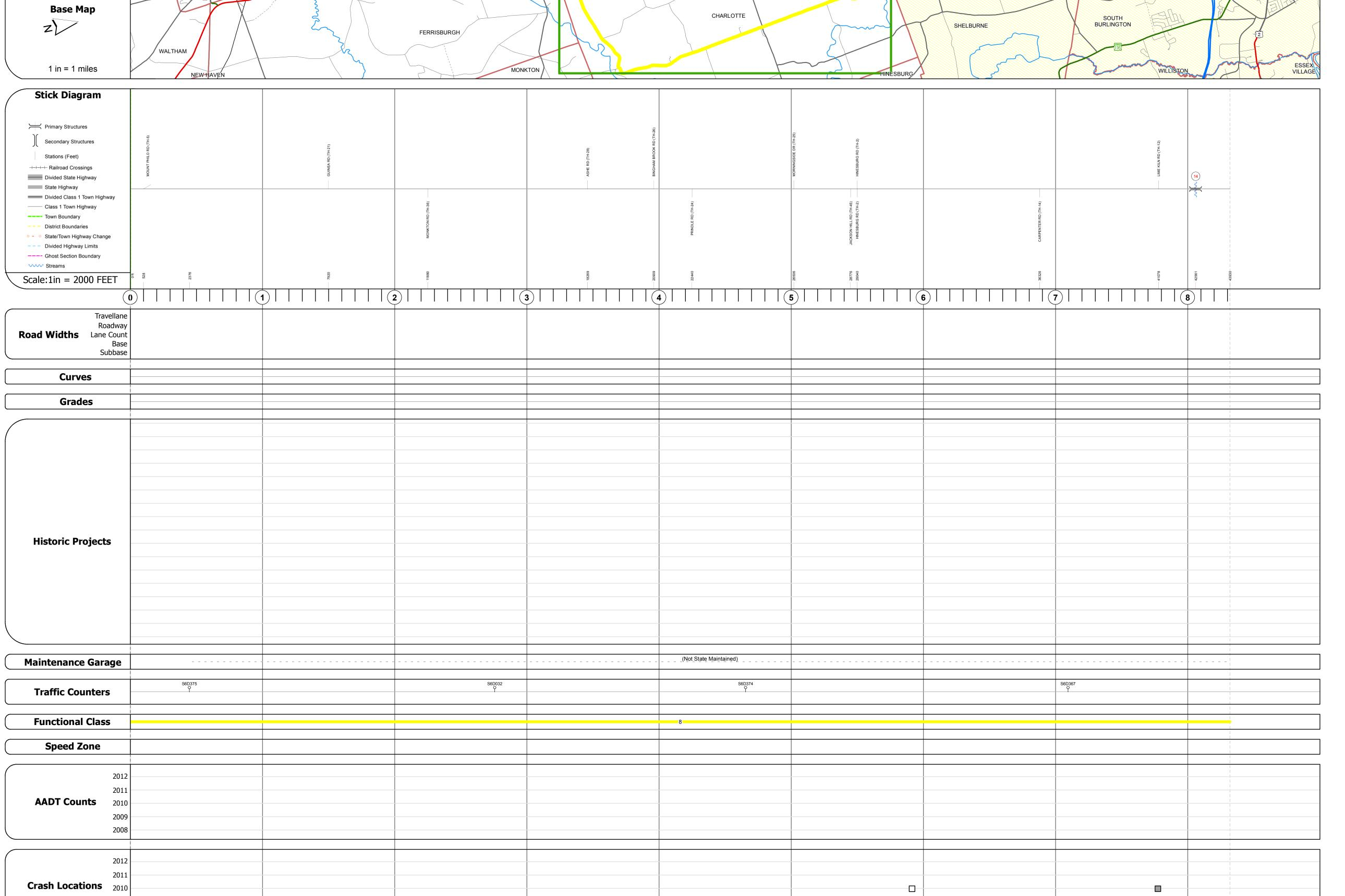
Route Log Progress Chart

Please Note: Errors and Omissions May Exist. Contact the VTrans Mapping Unit with questions or concerns.

DRAFT

DISTRICT TOWN ROUTE CHARLOTTE Min-0676



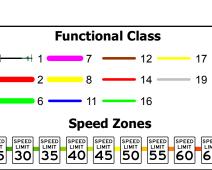


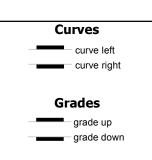
DESCRIPTION	BLOCK


Stringer/multi-beam or girder - 1957 Structure No. 100404001404041 Length: 69' Width: 24.1' Facility Carried: C2001 Bridge Type: ROLLED BEAM Features Intersected: LAPLATTE RIVER Surface: Bituminous Maintenance/Ownership: Town

2008

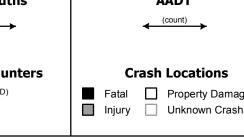
	Functional Class		
	→ 1 1 	1	
	2 8 — 14 —	1	
	6 — 11 — 16		
Speed Zones			
	PEED SPEED S	-	







Road Widths	
(ft) ★	
Traffic Counters	
(counter ID)	Fa
Y	Inj



ount)	0676
ocations	
Property Damage Only	
Jnknown Crash Type	

ROUTE

Min-0676

ETE mileage:

0.45 to 8.77