

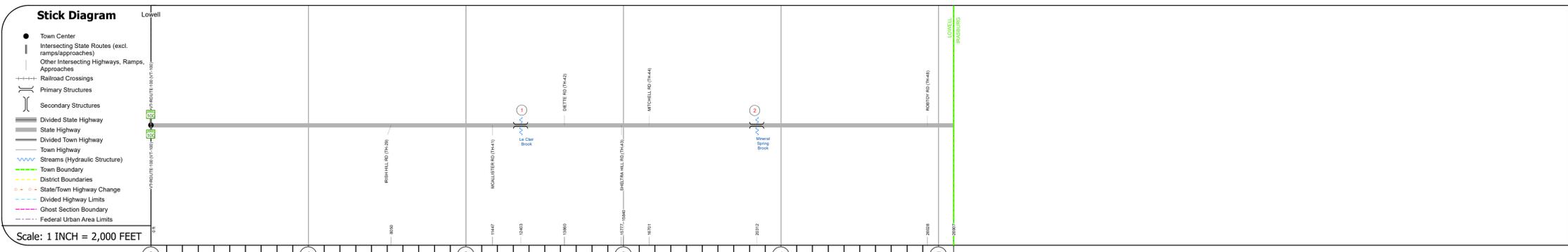
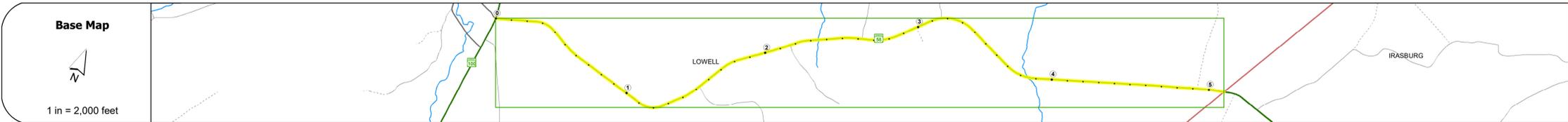


# Route Log and Progress Chart

**DRAFT**

Please Note: Errors and Omissions May Exist.  
Contact the VTrans Mapping Section with questions or concerns.



DISTRICT	TOWN	ROUTE
9	LOWELL	VT-58



## STRUCTURE DESCRIPTIONS

**Bridge 1:**  
Culvert - 1976  
Structure No. 300308000110131  
Length: 10'  
Under Clearance: 7.0'  
Weight Limit: 0  
Facility Carried: VT58  
Structure Type: RC BOX  
Features Intersected: LECLAIR BROOK  
Inspection Date: 12/2022  
Maintenance: State

**Bridge 2:**  
Culvert - 1977  
Structure No. 300308000210131  
Length: 20'  
Under Clearance: 6.0'  
Weight Limit: 0  
Facility Carried: VT58  
Structure Type: RC BOX  
Features Intersected: SPRING BROOK  
Inspection Date: 12/2022  
Maintenance: State



<b>Historic Projects</b> Unknown, Retreatment, Resurface, Bituminous Mix, Skippy Mix, Bituminous Seal Bituminous Concrete, Bituminous Macadam, Cold Plane and Bituminous Concrete, Concrete, Surface Treated Gravel, Plant Mix, Reclaimed Base and Bituminous Concrete	<b>Functional Class</b> 1 - Interstate System, 2 - Other Freeways and Expressways, 3 - Principal Arterial, 4 - Minor Arterial, 5 - Major Collector, 6 - Minor Collector	<b>Crash Locations</b> Fatal, Injury, Property Damage Only, Unknown Crash Type <b>High Crash Locations (HCL's)</b> HCL No. 1-100 (1-10), 101-200 (11-20), 201-300 (21-30), 301-400 (31-40), 401-800 (41-113)	<b>Mileage by Functional Class By Sheet</b> 0308 5 - Major Collector 5.096	<b>Mileage by Town By Sheet</b> LOWELL - V058-1013 5.096 of 5.096	<b>DISTRICT</b> 9	<b>TOWN</b> LOWELL	<b>Date:</b> 04/03/24	<b>ROUTE</b> VT-58 ETE mileage: 0.0 to 5.096
			<b>Page Total Mileage: 5.096 mi</b>		<b>Page Total Mileage: 5.096 mi</b>		<b>1 of 1</b> TWN mileage: 0.0 to 5.096	

For More Information Contact - Vermont Agency of Transportation, Policy, Planning and Intermodal Development Division - Mapping Section, 219 North Main Street, Barre, VT 05641 Telephone: 802-828-2600.