0.440

**TOTAL STATE HIGHWAY** 

TOTAL CLASS 2

TOTAL CLASS 3

**TOTAL TOWN** 

**TOTAL STATE** 

TOTAL, TRAVELED HIGHWAYS, FEB. 10, 2024: 1.383

0.440

0.42

0.860

0.523

0.523

MILEAGE SUMMARY

STATE HIGHWAY VT-30

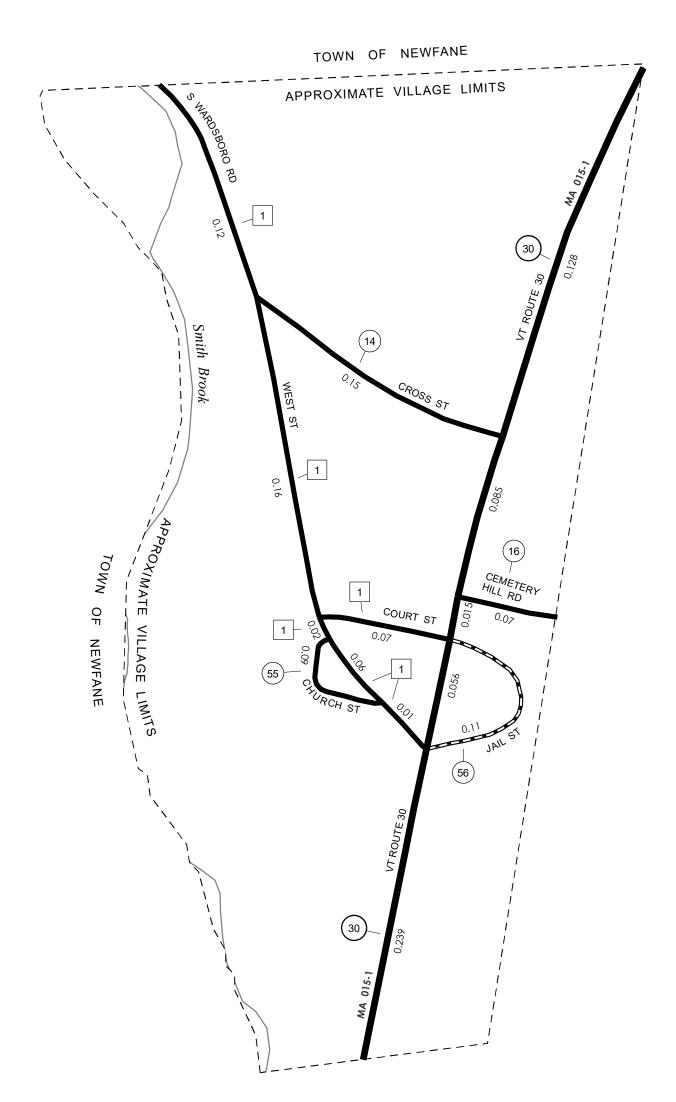
(Excludes Class 4 and Legal Trail Mileage)

CLASS 2

CLASS 3

488,000 486,000

<b>TOWN</b>	LENGTH IN MILES		
HWY.	CLASS	CLASS	
No.	3	4	TOWN ROAD NAME
14	0.15		CROSS ST
16	0.07		CEMETERY HILL RD
55	0.09		CHURCH ST
56	0.11		JAIL ST
TOTAL	0.42	0.00	



**POLITICAL SUBDIVISIONS** INTERSTATE OR DIVIDED HIGHWAY STATE - HARD SURFACE OR PAVED STATE BOUNDARY TOWN - HARD SURFACE OR PAVED --- COUNTY BOUNDARY U.S. ROUTE --- TOWN BOUNDARY STATE ROUTE --- VILLAGE BOUNDARY SOIL OR GRADED AND DRAINED EARTH --- URBAN COMPACT BOUNDARY = = UNIMPROVED OR PRIMITIVE CLASS 1 -u-u IMPASSABLE OR UNTRAVELED WATER BODY CLASS 2 -LT-LT LEGAL TRAIL → STREAM OR BROOK **BRIDGE OR CULVERT** - DISCONTINUED FEDERAL CLASSIFICATION IDENTIFIER

BRIDGE OR CULVERT > 20'

BRIDGE OR CULVERT 6' - 20'

VTCULVERTS CULVERT > 6'

B34 / C34 STATE BRIDGE OR CULVERT IDENTIFIER

B34 / C34 TOWN BRIDGE OR CULVERT IDENTIFIER

BIKE PATH STRUCTURE

VTCULVERTS BRIDGE

DISCLAIMER: The untraveled highways (laid-out town highways), discontinued highways, and legal trails hereon are those of which the Agency of Transportation has record; others may exist. Highway and bridge data by the Agency of Transportation. Town short structures drawn from the VTCULVERTS (formerly VOBCIT) online database. All other data from the Vermont Open Geodata Portal. Only named streams shown.

HIGHWAY CLASS CHANGE

PUBLIC LAND - NATIONAL FOREST

PUBLIC LAND - STATE/MUNICIPAL

·--- INACTIVE RAILROAD

NFR NATIONAL FOREST ROAD

**USGH** UNITED STATES GOV. HWY.

**ACE** ARMY CORPS OF ENGINEERS

---- RAILROAD

CLASS 3

CLASS 4

LEGAL TRAIL

P PARK AND RIDE

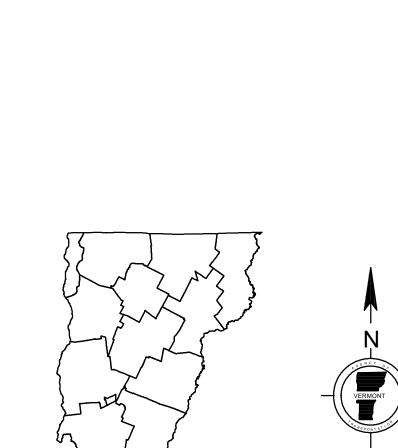
Vermont State Plane Coordinate System North American Datum of 1983 SPCS Zone Identifier: 4400 Geodetic Reference System 80 2,000-meter grid, Easting - Northing

MA MINOR ARTERIAL

MJC MAJOR COLLECTOR

MNC MINOR COLLECTOR

PA PRINCIPAL ARTERIAL



**VERMONT GENERAL HIGHWAY MAP** 

## Village of Newfane

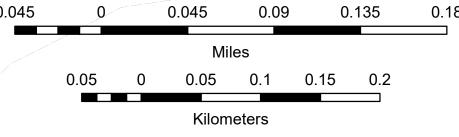
WINDHAM COUNTY

Transportation District #2

Prepared by the Vermont Agency of Transportation Division of Policy, Planning and Intermodal Development in cooperation with

U.S. Department of Transportation Federal Highway Administration

Mileage as of February 10, 2024 Map prepared July 30, 2024 SCALE 1:3,168



486,000 For more information contact: Vermont Agency of Transportation, Division of Policy, Planning & Intermodal Development - Mapping Section, 219 North Main Street, Barre, VT 05641 Telephone: 802-828-2600.

This map was funded in part through grants from the Federal Highway Administration, U.S. Department of Transportation. The representation of the authors expressed herein do not necessarily state or reflect those of the U.S. Department of Transportation.