DocuSigned by:

Representative, Agency of Transportation

**APPROVED** 

District 3, 4
Certcode 1405-0

# VEAR ENDING FEBRUARY 10, 2024

**Received** 3/11/2024

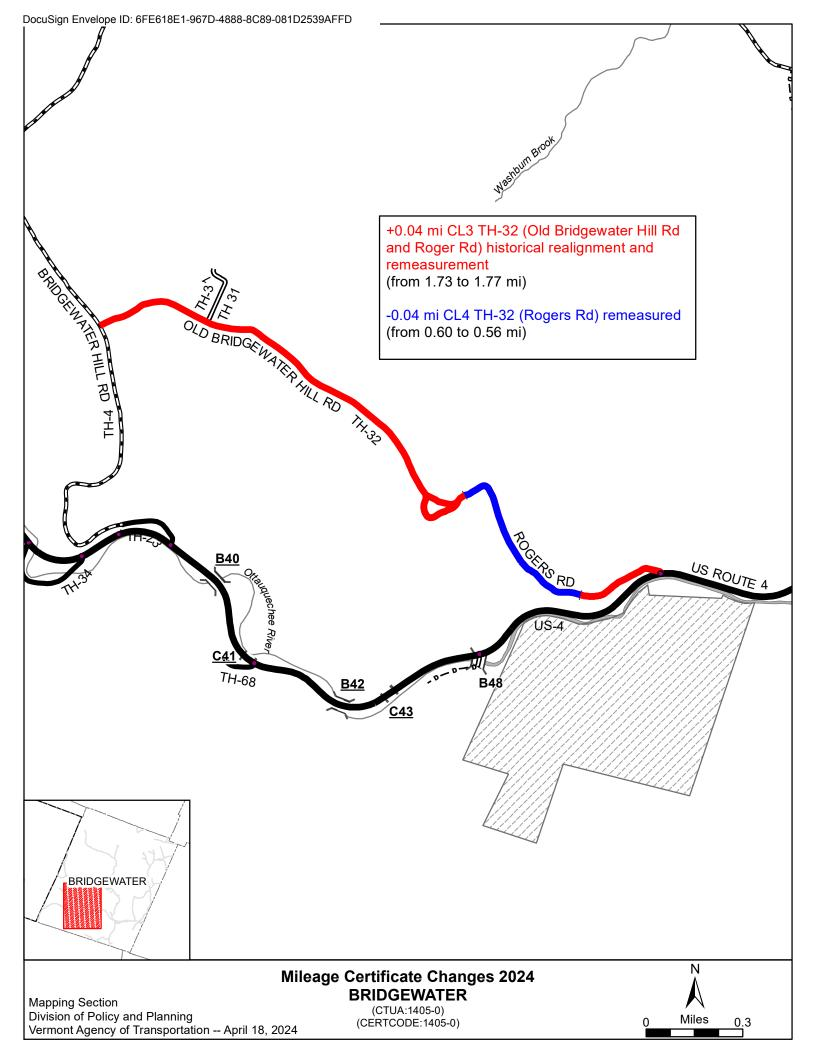
VTrans Mapping Section

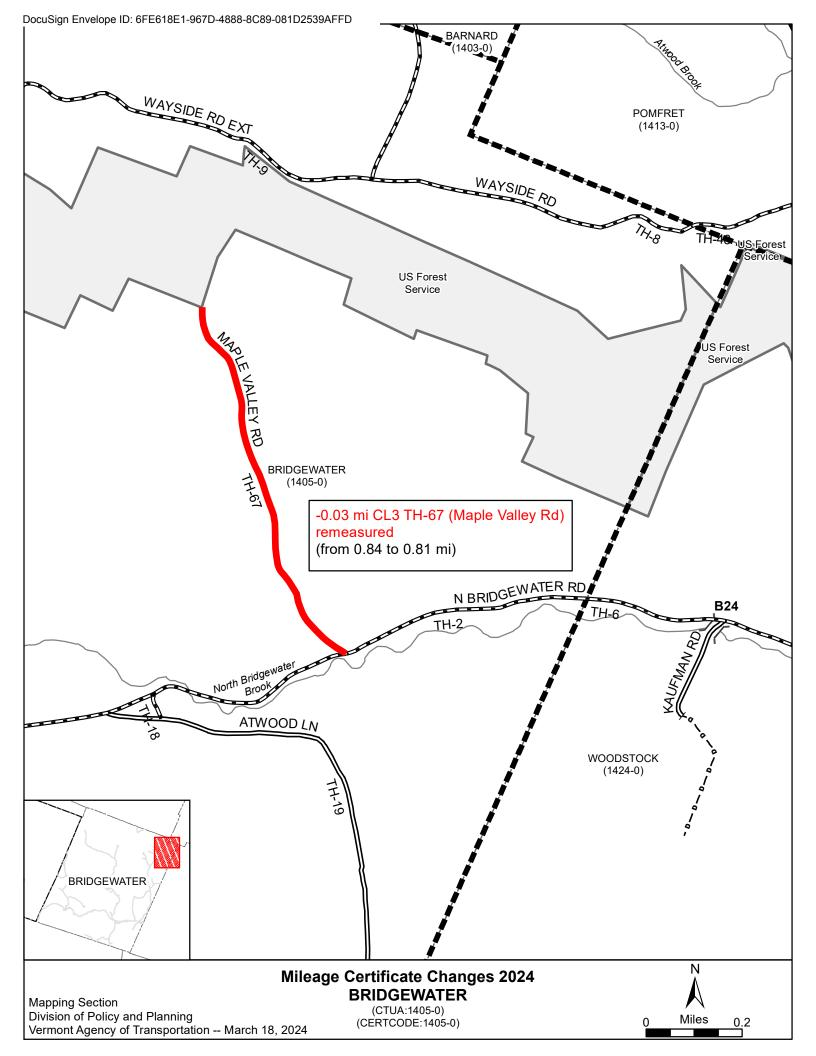
Fill out form, make and file a copy with the Town Clerk, and submit the Mileage Certificate on or before February 20, 2024 to: Vermont Agency of Transportation, Division of Policy, Planning and Intermodal Development, Mapping Section via email to: aot.mileagecertificates@vermont.gov or if necessary via mail to: VTrans PPAID - Mapping Section, 219 North Main Street, Barre VT 05641.

We, the members of the legislative body of BRIDGEWATER in WINDSOR County on an oath state that the mileage of highways, according to Vermont Statutes Annotated, Title 19, Section 305, added 1985, is as follows:

Town Highways	Previous Mileage	Added Mileage	Subtracted Mileage	Total	Scenic Highways
Class 1	0.000			-	0.000
Class 2	8.610			8.619	0.000
Class 3	36.70	0.01		36.71	0,000
State Highway	10.689			10.689	0.000
Total	55.999	0.01		56.009	0.000
* Class 1 Lane	0.000			-	
* Class 4	9.86		0.04	9.82	0.000
* Legal Trail	1.22			1.22	
			ic of completion un	<b>d Opening".</b> K.A 4/1	1/2024
. DISCONTINUED: F				4/1	
. DISCONTINUED: F  . RECLASSIFIED/RE  0.04 mi CL3 TH-32 (Old B  0.04 mi CL4 TH-32 (Rogen  0.03 mi CL3 TH-67 (Maple	Please attach SIGNE  MEASURED: Plea  ridgewater Hill Rd) his s Rd) remeasured	ED copy of proce ase attach SIGNE storical realignme	edings (minutes of n ED copy of proceedin	4/1 neeting).	1/2024 - DS 2/11/A
. RECLASSIFIED/RE 0.04 mi CL3 TH-32 (Old B 0.04 mi CL4 TH-32 (Rogen	Please attach SIGNE  MEASURED: Plea  ridgewater Hill Rd) his  s Rd) remeasured  Valley Rd) remeasure	ED copy of proce use attach SIGNE storical realignme	redings (minutes of notes of notes of notes of notes of proceeding the notes of the notes of the notes of notes	neeting).	1/2024 - DS 2/11/A 
. <i>RECLASSIFIED/RE</i> 0.04 mi CL3 TH-32 (Old B 0.04 mi CL4 TH-32 (Rogen 0.03 mi CL3 TH-67 (Maple	Please attach SIGNE  MEASURED: Plea ridgewater Hill Rd) his Rd) remeasured Valley Rd) remeasure S: Please attach a c	ED copy of processes attach SIGNE storical realignments of order descent copy of order d	edings (minutes of national continues of national continues of national continues of national continuity of nation	4/1 meeting).  mgs (minutes of notice the second distribution of the second	1/2024 - DS 2/11/A 
. RECLASSIFIED/RE 0.04 mi CL3 TH-32 (Old B 0.04 mi CL4 TH-32 (Roger 0.03 mi CL3 TH-67 (Maple 1. SCENIC HIGHWAY THERE ARE NO CHAI	Please attach SIGNE  MEASURED: Plea  ridgewater Hill Rd) hi s Rd) remeasured  Valley Rd) remeasure  S: Please attach a control  NGES IN MILEAGE  ES - PLEASE SIG	ED copy of processes attach SIGNE storical realignment copy of order descriptions.	edings (minutes of national continues of national continues of national continues of national continuity of nation	4/1 meeting).  mgs (minutes of notice the second distribution of the second	1/2024 - DS 2/11/A 
. RECLASSIFIED/RE. 0.04 mi CL3 TH-32 (Old B 0.04 mi CL4 TH-32 (Rogen 0.03 mi CL3 TH-67 (Maple 0. SCENIC HIGHWAY	Please attach SIGNE  MEASURED: Plea  ridgewater Hill Rd) hi s Rd) remeasured  Valley Rd) remeasure  S: Please attach a control  NGES IN MILEAGE  ES - PLEASE SIG	ED copy of processes attach SIGNE storical realignment copy of order descriptions.	edings (minutes of national continues of national continues of national continues of national continuity of nation	4/1 meeting).  mgs (minutes of notice the second distribution of the second	1/2024  -DS 2/M/A  meeting).
. RECLASSIFIED/RE 0.04 mi CL3 TH-32 (Old B 0.04 mi CL4 TH-32 (Roger 0.03 mi CL3 TH-67 (Maple 1. SCENIC HIGHWAY THERE ARE NO CHAI	MEASURED: Plea ridgewater Hill Rd) his Rd) remeasured Valley Rd) remeasures S: Please attach a co	ED copy of processes attach SIGNE storical realignment copy of order deserved.  E: Place an X	ED copy of proceeding and legally clarified and lignating/discontinuation the box and sign legally clarified and legally clarified a	neeting).  ngs (minutes of not remeasured ling Scenic Highway).  pelow.	1/2024  DS  AMA  meeting).

DATE: 4/22/2024





# Alley, Kerry

From: Alley, Kerry

**Sent:** Friday, January 12, 2024 2:45 PM **To:** nlr.bridgewater@gmail.com

**Subject:** RE: maps

Thanks Nancy!

So the certificate is good to go with the changes as written.

Thanks again!

Kerry

From: nlr.bridgewater@gmail.com <nlr.bridgewater@gmail.com>

**Sent:** Thursday, January 11, 2024 12:22 PM **To:** Alley, Kerry < Kerry. Alley@vermont.gov>

Subject: RE: maps

You don't often get email from <a href="mailto:nlr.bridgewater@gmail.com">nlr.bridgewater@gmail.com</a>. Learn why this is important

EXTERNAL SENDER: Do not open attachments or click on links unless you recognize and trust the sender.

Good morning Kerry,

I think that you are as close as we are going to get, the town trucks turn around just above the driveway to #143 was Roger's now Dent. This is where the Class 4 begins.

Thank you, Nancy

From: Alley, Kerry < <a href="mailto:Kerry.Alley@vermont.gov">Kerry & Kerry.Alley@vermont.gov</a> Sent: Wednesday, January 10, 2024 11:06 AM

To: nlr.bridgewater@gmail.com

Subject: RE: maps

Good morning Nancy,

Here are two images showing TH-32 near the dwelling at 126 Rogers Rd and the turnoff to the northeast (to what I believe is the property of the Roger in the road's name). I've highlighted (in light blue) what I believe you indicated is the class 4 section of TH-32. The second image also shows the approximate location of the parcel boundaries, in case they are relevant to locating where the CL4 portion begins.

Can you and those who maintain the roads verify that I've mapped this location correctly, or provide additional information if it needs to be modified?

Thanks again for your assistance!

# Kerry





From: <a href="mailto:nlr.bridgewater@gmail.com">nlr.bridgewater@gmail.com</a>>

**Sent:** Monday, January 8, 2024 12:03 PM **To:** Alley, Kerry < <u>Kerry.Alley@vermont.gov</u>>

Subject: maps

You don't often get email from nlr.bridgewater@gmail.com. Learn why this is important

EXTERNAL SENDER: Do not open attachments or click on links unless you recognize and trust the sender.

Good morning Kerry,

I may be jumping the gun here, but I thought that after we spoke last Monday regarding Bridgewater's mapping questions related to TH #32 & #67, you were going to send the Annual Mileage Certificate information on to me. As of this am, I have not received anything.

Best,

#### Nancy

Nancy Robinson Bridgewater Town Clerk 45 Southgate Loop Bridgewater, VT 05034 802-672-3334 x1

Hours: Monday-Thursday 8:00 am to 4:00 pm.

Confidentiality Notice: The information contained in this e-mail and any attachments is privileged and confidential and may contain information that is protected by law. It is intended only for the use of the addressee(s) indicated above. Use or disclosure of information e-mailed in error is respectfully prohibited. If you have received this e-mail in error, please contact the sender and immediately delete the original message.

Notice - Under Vermont's Public Records Act, all e-mail, e-mail attachments as well as paper copies of documents received or prepared for use in matters concerning City business, concerning a City official or staff, or containing information relating to City business are likely to be regarded as public records which may be inspected by any person upon request, unless otherwise made confidential by law. If you have received this message in error, please notify us immediately by return email. Thank you for your cooperation.

# QUITCLAIM DEED

KNOW ALL PERSONS BY THESE PRESENTS that the Town of Bridgewater, a Vermont municipal corporation in the County of Windsor and State of Vermont, Grantor, in the consideration of One Dollar and other good and valuable consideration, paid to its full satisfaction by Richard Broggi and Ellen Broggi, husband and wife, of Bridgewater, Vermont, Grantees, does REMISE, RELEASE, AND FOREVER QUITCLAIM unto the said Grantees, their heirs and assigns forever, all right and title which the said Town of Bridgewater, and its successors and assigns has in and to certain lands and premises in the Town of Bridgewater, County of Windsor, and State of Vermont, described as follows, viz:

Parcel A, as depicted on the survey plat entitled, "Lands Surveyed For: Richard & Ellen Broggi," prepared by Robert W. Farnsworth, R.L.S., Drawing No. 21-2534, dated October 11, 2021. Reference is made to Drawing No. 21-2534A, dated October 19, 2021 for the metes and bounds description of Parcel A. Parcel A contains 9.97 acres, more or less.

Parcel B, as depicted on the survey plat entitled, "Lands Surveyed For: Richard & Ellen Broggi," prepared by Robert W. Farnsworth, R.L.S., Drawing No. 21-2534, dated October 11, 2021. Reference is made to Drawing No. 21-2534A, dated October 19, 2021 for the metes and bounds description of Parcel B. Parcel B contains 0.24 acres, more or less.

Parcel C, as depicted on the survey plat entitled, "Lands Surveyed For: Richard & Ellen Broggi," prepared by Robert W. Farnsworth, R.L.S., Drawing No. 21-2534, dated October 11, 2021. Reference is made to Drawing No. 21-2534A, dated October 19, 2021 for the metes and bounds description of Parcel C. Parcel C contains 1.37 acres, more or less.

Parcel D, as depicted on the survey plat entitled, "Lands Surveyed For: Richard & Ellen Broggi," prepared by Robert W. Farnsworth, R.L.S., Drawing No. 21-2534, dated October 11, 2021. Reference is made to Drawing No. 21-2534A, dated October 19, 2021 for the metes and bounds description of Parcel D contains 4.02 acres, more or less.

Parcel E, as depicted on the survey plat entitled, "Lands Surveyed For: Richard & Ellen Broggi," prepared by Robert W. Farnsworth, R.L.S., Drawing No. 21-2534, dated October 11, 2021. Reference is made to Drawing No. 21-2534A, dated October 19, 2021 for the metes and bounds description of Parcel E. Parcel E. 32.02 contains, more or less.

The survey plat entitled, "Lands Surveyed For: Richard & Ellen Broggi" including Drawing No. 21-2534 and Drawing No. 21-2534A, are recorded at Map Slide 196 A and B of the Bridgewater land records.

The purpose of this deed is to establish and confirm the present location and boundaries of the three-rod right-of-way for Old Bridgewater Hill Road, Bridgewater Town Highway 32, as it presently exists, and to release and quitclaim to the Grantees, their heirs and assigns, any interest the Town of Bridgewater may have to the right-of-way for Old Bridgewater Hill Road, Bridgewater Town Highway 32, as said right-of-way may have existed in one or more prior locations over and upon the lands of the Grantees. Reference is made to the Quitclaim Deed from Richard Broggi and Ellen Broggi to the Town of Bridgewater, of even date and to be recorded herewith.

Reference is also made to any above-mentioned instruments, the records thereof, the references therein made, and their respective records and references, in further aid of this description.

TO HAVE AND TO HOLD all of right and title and interest in and to said quitclaimed premises, with the privileges and appurtenances thereof, to the said Grantees, **Richard Broggi and Ellen Broggi**, and their heirs and assigns forever. AND FURTHERMORE, the said Grantor, **Town of Bridgewater**, does for itself and its successors and assigns, covenant with the said Grantees, and their heirs and assigns, that from and after the ensealing of these presents, the said **Town of Bridgewater** will have and claim no right, in, or to the said quitclaimed premises, except as set forth herein.

IN WITNESS WHEREOF, Grantor hereunto sets it hand and seal this 6 day of 1000, 2021.

TOWN OF BRIDGWATER

Lynne Bertram, Selectboard Chair

Duly Authorized

STATE OF VERMONT COUNTY OF WINDSOR

At Bridgewater, Vermont, this  $\sqrt{\rho}$  day of  $\sqrt{\rho}$  day of  $\sqrt{\rho}$  2021, personally appeared Lynne Bertram, Selectboard Chair and Duly Authorized Agent of the Town of Bridgewater, and she acknowledged this instrument, by her subscribed, to be her free act and deed and the free act and deed of the Town of Bridgewater.

Before me,

Notary Public

Commission No. 157. 000/4/6

My commission expires: 31 2023

BRIDGEWATER TOWN CLERK'S OFFICE

Rec'd for Record Dec 7 20 21: A.D.

At // o'clock ob minutes A

Recorded in Book 101 Page 594 595

Allest: Kancy Kalum On Town Clerk

ACKNOWLEDGEWENT

RETURNED

RECEIVED

(Including certificates and if required, ACT 250 disclosure statement) and tax paid.

Return number # 2/-132

Signed Hanny Kalumin

Date Dec 70 2021

#### QUITCLAIM DEED

KNOW ALL PERSONS BY THESE PRESENTS that we, Richard Broggi and Ellen Broggi, husband and wife, of Bridgewater, Vermont, Grantors, in the consideration of One Dollar and other good and valuable consideration, paid to our full satisfaction by the Town of Bridgewater, a Vermont municipal corporation in the County of Windsor and State of Vermont, Grantee, do REMISE, RELEASE, AND FOREVER QUITCLAIM unto the said Grantee, its successors and assigns forever, all right and title which we Richard Broggi and Ellen Broggi, have in and to certain lands and premises in the Town of Bridgewater, County of Windsor, and State of Vermont, described as follows, viz:

The right-of-way for Old Bridgewater Hill Road, as depicted on the survey plat entitled, "Lands Surveyed For: Richard & Ellen Broggi," prepared by Robert W. Farnsworth, R.L.S., Drawing No. 21-2534, dated October 11, 2021. Reference is made to Drawing No. 21-2534A, dated October 19, 2021 for the metes and bounds description of the right-of-2ay. Said right-of-way is three rods wide. The survey plat entitled, "Lands Surveyed For: Richard & Ellen Broggi" including Drawing No. 21-2534 and Drawing No. 21-2534A, are recorded at Map Slide 196 A and B of the Bridgewater land records.

The purpose of this deed is to establish and confirm the present location and boundaries of the three-rod right-of-way for Old Bridgewater Hill Road, Bridgewater Town Highway 32, as it presently exists over and upon the lands of the Grantors. Reference is made to the Quitclaim Deed from the Town of Bridgewater to Richard Broggi and Ellen Broggi, of even date and to be recorded herewith. Reference is also made to any above-mentioned instruments, the records thereof, the references therein made, and their respective records and references, in further aid of this description.

TO HAVE AND TO HOLD all of right and title and interest in and to said quitclaimed premises, with the privileges and appurtenances thereof, to the said Grantee, the **Town of Bridgewater**, and its successors and assigns forever. AND FURTHERMORE, the said Grantors, **Richard Broggi and Ellen Broggi**, do for themselves and their heirs and assigns, covenant with the said Grantee, and its successors and assigns, that from and after the ensealing of these presents, the said **Richard Broggi and Ellen Broggi** will have and claim no right in or to the said quitclaimed premises, except as set forth herein.

IN WITNESS WHEREOF, Grantor hereunto sets it hand and seal this /2-day of \_\_\_\_\_\_\_, 2021.

Richard Broggi

Ellen Broggi

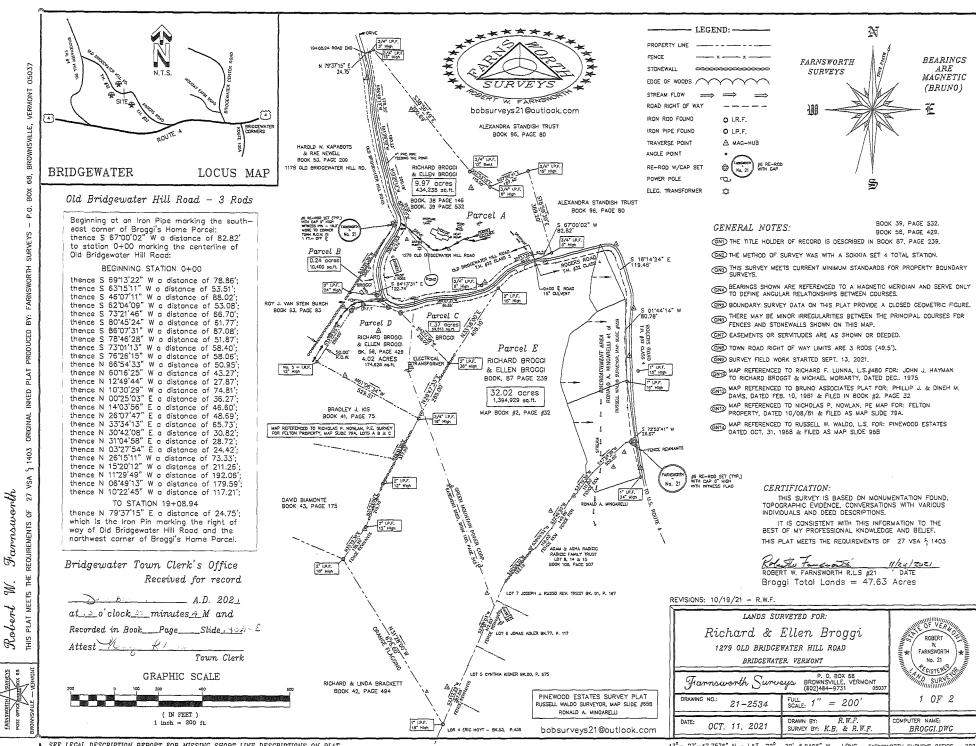
STATE OF VERMONT COUNTY OF WINDSOR

At Bridgewater, Vermont, this day of <u>leanhers</u> 2021, personally appeared Richard Broggi and Ellen Broggi and they acknowledged this instrument, by them subscribed, to be their free act and deed.

BRIDGEWATER TOWN CLERK'S OFFICE					
Rec'd for Record Dec	<u>ク</u> 20 <u>2/</u> A.D.				
At // o'clock OO					
Recorded in Book 101	Page_ <u>596</u>				
Attest: Hayar La	Lucy & GAS Town Clark				

Before me, Kanny Kaluman Notary Public

Commission No.# 150,00 1416 My commission expires: Jon 31 2023



# Alley, Kerry

**From:** nlr.bridgewater@gmail.com

Sent: Wednesday, November 3, 2021 12:36 PM

**To:** Croft, Johnathan

**Cc:** Alley, Kerry; DeAndrea, Pam

**Subject:** RE: TH 32

**Categories:** Z\_Pending\_Change, Z\_Needs\_Investigation

#### EXTERNAL SENDER: Do not open attachments or click on links unless you recognize and trust the sender.

Good afternoon,

I have researched the town records and do not find mush if any mention of this road. I didn't even have the information that you sent here last week, I have now included in that road file. Guess we wait to see what the attorneys come up with.

Thank you so much for all of your help and research.

Best, Nancy

From: Croft, Johnathan < Johnathan. Croft@vermont.gov>

Sent: Wednesday, November 3, 2021 9:19 AM

To: nlr.bridgewater@gmail.com

Cc: Alley, Kerry <Kerry.Alley@vermont.gov>; DeAndrea, Pam <Pam.DeAndrea@vermont.gov>

Subject: RE: TH 32

#### Good morning Nancy,

I have taken a look in our files and am unable to find any reference to changes to the alignment of TH-32 (Old Bridgewater Hill Road). Maybe there is something in your town records between 1947 and 1949 that might reflect a change, or possibly there was no process followed when this change was made. At this point, I don't think that I have any additional information that I can provide on this.

#### Johnathan

Johnathan Croft | Mapping Section Chief Vermont Agency of Transportation 219 North Main Street | Barre, VT 05641 802-828-2600 | johnathan.croft@vermont.gov



**This is our shot, Vermont!** Everyone age 12 and older is now eligible for a COVID-19 vaccine. Sign up for your shot today at <a href="https://example.com/my/accine">healthvermont.gov/My/accine</a> or follow @healthvermont on <a href="mailto:Facebook">Facebook</a> and <a href="mailto:Twitter">Twitter</a> for walk-in opportunities. **#OurShotVT** 

From: nlr.bridgewater@gmail.com <nlr.bridgewater@gmail.com>

Sent: Wednesday, October 27, 2021 3:58 PM

To: Croft, Johnathan < Johnathan. Croft@vermont.gov>

Cc: Alley, Kerry < Kerry.Alley@vermont.gov >; DeAndrea, Pam < Pam.DeAndrea@vermont.gov >

Subject: RE: TH 32

#### EXTERNAL SENDER: Do not open attachments or click on links unless you recognize and trust the sender.

Hi Jon,

This is the section of the road that I am speaking about. In a nutshell, the property owner wants the town to do a quit claim deed to him for the section of road that you have highlighted in yellow and the property owner in turn will deed the curved/half circle section to the town. So what I am looking for is documentation that the old road was laid out and given up or abandoned and that a new road was laid out. Not finding much documentation related to the relocation or realignment.

Thank you for forwarding the information that you found on to me.

Best, Nancy

From: Croft, Johnathan < <u>Johnathan.Croft@vermont.gov</u>>

Sent: Wednesday, October 27, 2021 1:53 PM

To: nlr.bridgewater@gmail.com

Cc: Alley, Kerry < Kerry.Alley@vermont.gov >; DeAndrea, Pam < Pam.DeAndrea@vermont.gov >

Subject: RE: TH 32

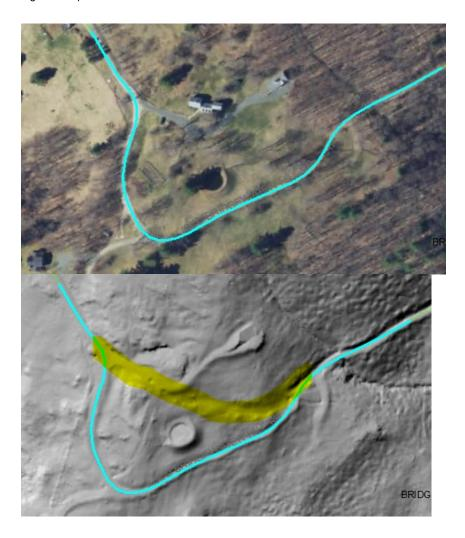
# Good afternoon Nancy,

I took a look into the file regarding TH-32 (Old Bridgewater Hill Road) and see that there was a reclassification that occurred in 1993, but don't see any reference to any relocations or realignments of this highway.

Please a PDF of the 1993 mileage certificate and supporting documentation at the following link:

https://vtransmaps.vermont.gov/Maps/Publications/MileageCertificates/ArchivedMileageCertificates/Windsor Co/BRIDGEWATER/1993 C.pdf

We don't seem to have records of this, but there could have been a realignment of the highway in the late 1940's, as there seems to be a remnant of an old roadbed visible in the lidar data, noted in the yellow highlight on the right. This is at the end of the class 4 segment



The 1947 map

(https://vtransmaps.vermont.gov/Maps/TownMapSeries/Windsor\_Co/BRIDGEWATER/BRIDGEWATER\_BRID

I am not sure if this is the segment of highway in question or not, but if you have any further questions regarding this, please let me know.

#### **Johnathan**

Johnathan Croft | Mapping Section Chief Vermont Agency of Transportation 219 North Main Street | Barre, VT 05641 802-828-2600 | johnathan.croft@vermont.gov



**This is our shot, Vermont!** Everyone age 12 and older is now eligible for a COVID-19 vaccine. Sign up for your shot today at <a href="https://example.com/my/accine">healthvermont.gov/My/accine</a> or follow @healthvermont on <a href="mailto:Facebook">Facebook</a> and <a href="mailto:Twitter">Twitter</a> for walk-in opportunities. **#OurShotVT** 

From: <a href="mailto:nlr.bridgewater@gmail.com">nlr.bridgewater@gmail.com</a>>

Sent: Wednesday, October 27, 2021 12:38 PM

To: Croft, Johnathan < Johnathan.Croft@vermont.gov >

Subject: TH 32

# **EXTERNAL SENDER:** Do not open attachments or click on links unless you recognize and trust the sender.

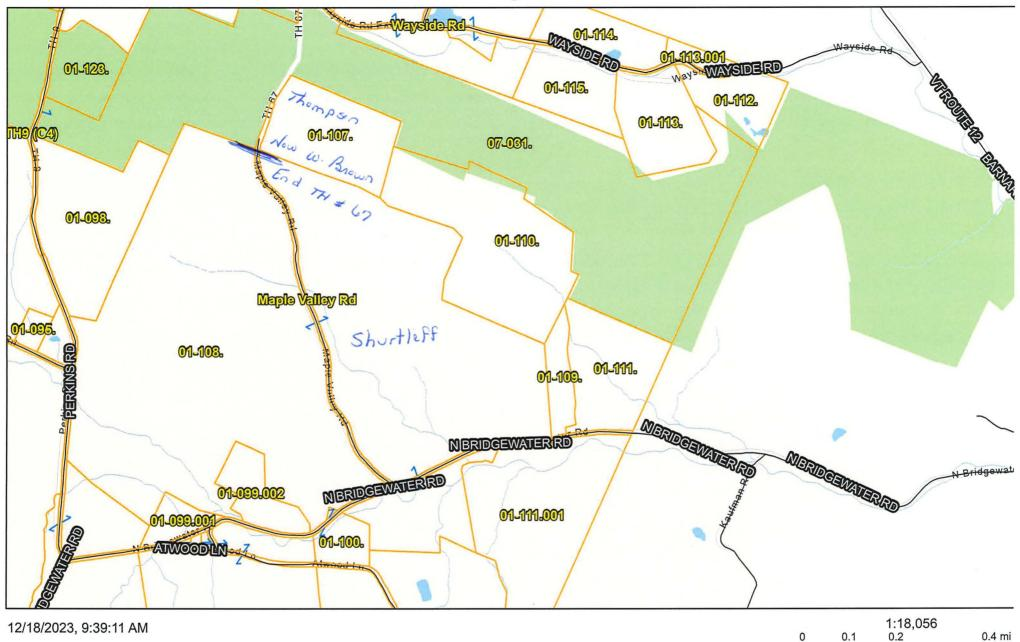
Good afternoon Jon,

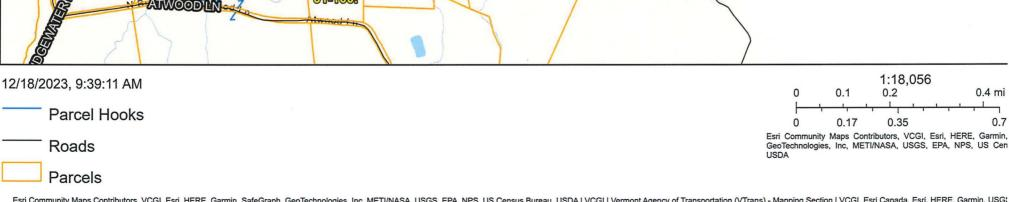
Hope all is well with you and your family. Seems like it has been while since I last reached out to you for information/assistance. Today I am in search of information regarding TH 32, Old Bridgewater Hill Road. A property owner is concerned that the road got relocated sometime in the past (?1980's) and that he should clean up title to his property by quit claiming deeds back and forth between himself and the town. If the road was relocated, wasn't some kind of paperwork done at that time? Anything that you can find will be most helpful.

Best and thanks to you,

Nancy Robinson Bridgewater Town Clerk

# Bridgewater





#### WARRANTY DEED

KNOW ALL MEN BY THESE PRESENTS that we, ROGER B. THOMPSON and ALICE G. THOMPSON, Trustees of the 1997 Inter Vivos Joint Trust Agreement of Roger B. Thompson and Alice G. Thompson, U.T.A. July 2, 1997, of Bridgewater, Vermont, Grantors, in the consideration of ONE DOLLAR AND OTHER VALUABLE CONSIDERATION paid to our full satisfaction by WALTER BROWN and SARAH BROWN, Husband and Wife, of Pensacola, Florida, Grantees, by these presents, do freely GIVE, GRANT, SELL, CONVEY AND CONFIRM unto the said Grantees, WALTER BROWN and SARAH BROWN, Husband and Wife, as tenants by the entirety, and their heirs and assigns forever, a certain piece of land in Bridgewater, in the County of Windsor, and State of Vermont, described as follows, viz:

Being a portion of the same lands and premises conveyed to the Grantors (Thompson) by Albert Francis Thompson and Sarah F. Thompson by Deed dated August 19, 1963, and recorded in Book 34 at Page 250 of the Bridgewater Land Records, wherein said lands and premises were more particularly described as follows:

"A portion of the premises conveyed by Elizabeth E. Thompson to Albert Francis Thompson and Sarah F. Thompson by a deed dated October 20, 1950 which deed is recorded in the land records of Bridgewater on Page 217 of Book 32 and in the land records of Woodstock on Page 226 of Book 51.

The parcel hereby conveyed is the westerly portion of the Maxham Lot referred to in the second paragraph of said deed, said Maxham lot consisting of 100 acres, more or less. The portion thereof hereby conveyed consists of 30 acres and is described as follows:

Beginning at a point on the easterly side of the pent road leading from North Bridgewater to the property of Irving Shurtleff; thence running along said Shurtleff's line to a stone post being the southeast corner of the parcel hereby conveyed; thence running at right angles in a northerly direction to the boundary line between the conveyed parcel and the Wayside property, so-called; thence running westerly along the boundary of the Wayside property to the easterly side of the pent road above mentioned; thence southerly along the easterly side of the said pent road to the point and place of beginning.

The easterly line of the parcel hereby conveyed is at the bottom of a steep bank!

Reference is made to the above deed and to the record thereof for further particulars of description."

Also, EXPRESSLY EXCLUDED FROM the subject lands and premises are those lands and premises condemned through the Final Judgment of Condemnation by the United States of America consisting of 6.16 acres of land, more or less, as noted in the Judgment of Condemnation filed in Book 44 at Page 338 of the Bridgewater Land Records and which parcel of condemned and excluded land is noted on a certain survey drawn by C. T. Male Associates, P.C., dated the 24th day of May 1991 and recorded in Map Slide #11B of the Bridgewater Land Records, which parcel condemned is noted on said map as Parcel #206-15.

Also, EXPRESSLY INCLUDED IN the above conveyed and described lands and premises is a certain Right of Way for highway purposes, as conveyed to the Grantors (Thompson) by Deed of Irving Shurtleff, Husband and Wife, by Deed dated October 10, 1966, and recorded in Book 35 at Page 224 of the Bridgewater Land Records, wherein said lands and premises were more particularly described as follows:

"Being a right-of-way for highway purposes, said strip being two (2) rods in width and leading from the Town Road established and the right-of-way for which was deeded by even date by the Grantors hereunder to the Town of Bridgewater, in a southerly direction from the end of said Town Road and right-of-way as deeded by

LAW OFFICES OF
WRIGHT, REEVES
& VOLLERS
SUNSET FARM OFFICES
WOODSTOCK, VERMONT
05091

BK 74

the Grantors to the Town of Bridgewater of even date, to land now or formerly of the Grantees hereunder. Said right-of-way being for the purpose of ingress and egress to the land of the Grantees hereunder and the length of said right-of-way being one (1) rod.

Reference may be had to the above mentioned deed and the records therein contained for further particulars of description."

This property is subject to any and all water rights, utility line easements or Town highway rights of way of record as they may appear of record and effect title to the subject lands and premises.

Reference is made to a conveyance by Roger B. Thompson and Alice G. Thompson to themselves as Co-Trustees of the aforesaid Joint Trust Agreement dated July 2, 1997, by Deed dated July 2, 1997, and recorded in Book 56 at Pages 129-130 of the Bridgewater Land Records.

TO HAVE AND TO HOLD said granted premises, with all the privileges and appurtenances thereof, to the said Grantees, WALTER BROWN and SARAH BROWN, Husband and Wife, as tenants by the entirety, and their heirs and assigns, to their own use and behoof forever; And, we, the said Grantors, ROGER B. THOMPSON and ALICE G. THOMPSON, Trustees as aforesaid, for ourselves and our heirs, executors and administrators, do covenant with the said Grantees, WALTER BROWN and SARAH BROWN, Husband and Wife, and their heirs and assigns, that until the ensealing of these presents, we are the sole owners of the premises and have good right and title to convey the same in manner aforesaid, that they are FREE FROM EVERY ENCUMBRANCE, except as aforesaid; and we hereby engage to WARRANT AND DEFEND the same against all lawful claims whatever; except as aforesaid.

ROGER B. THOMPSON, Trustee of the 1997
Inter Vivos Joint Trust Agreement of Roger B.
Thompson and Alice G. Thompson, U.T.A. July 2,
1997

ALICE THOMPSON, Trustee of the 1997 Inter Vivos Joint Trust Agreement of Roger B. Thompson and Alice G. Thompson, U.T.A. July 2,

Notary Public

STATE OF VERMONT COUNTY OF WINDSOR, SS.

At day of day of , this day of , 2005, personally appeared ROGER B. THOMPSON and ALICE G. THOMPSON, Trustees of the 1997 Inter Vivos Joint Trust Agreement of Roger B. Thompson and Alice G. Thompson, U.T.A. July 2, 1997, and they acknowledged the foregoing instrument, by them sealed and sybscribed, to be their free act and deed.

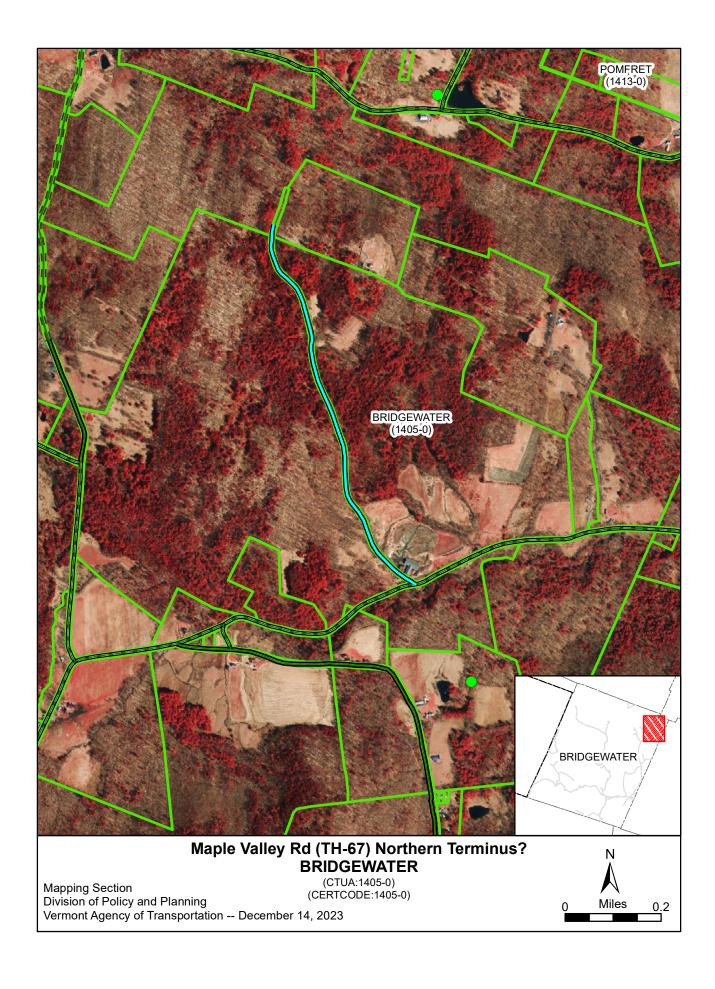
Before file,

My Commission Expires: 02/10/07

WRIGHT, REEVES
& VOLLERS
SUNSET FARM OFFICES
WOODSTOCK, VERMONT

C:\Company\T\Thompson\Brown-Sale\Warranty-Deed-Brown.wpd

Page 2



# ROAD INVENTORY FORM

VERMONT AGENCY OF TRANSPORTATION
PLANNING DIVISION
MAPPING AND ROAD INVENTORY SECTION

PARTY CHIEF	TAY H. Killow	TOWN_BRIGGEWATER
	Malx Properties	COUNTY WINDSOR HWY, DIST, NO. 4
TOWN OFFICIAL	JAMES OKANHUES	ROAD SYSTEM & NO. 7-67
TITLE	James Okushveg	ROAD SYSTEM & NO. 7-67  SHEET NO. OF DATE 9/3/90
SURFACE	SHOULDER TYPE WIDTH SIDEWALK TYPE R R R WIDTH TYPE AD CLASS	REMARKS ROGER TROMPSON'S DRIVEWAY
TYPE &	SHOULDER TYPE WIDTH SIDEWALK TYPE R WIDTH DITCHES CONDITION ROAD CLASS	
WIDTH		
	LT. RT. LT. RT. D U C	
		1
THE STATE OF THE S		
**		To (f)
		5 ND
		081 - 50
		0 80 30°
		0 75 80°
		700
		023 80°
		T-3
D-1	4	000
		7=3

CERTIFICATE OF COMPLETION AND OPENING LE A HIGHWAY FOR PUBLIC TRAVEL

Measured

OFFICE OF THE SELECTMEN TOWN OF BRIDGEWATER, VERMONT

Margaret Phelps, Town Clerk Town of Bridgevater Bridgewater, Vermont

Pursuant to Section 16, No. 250 of the Acts of 1957, this is to certify that the following described section of highway in the Town of Bridgewater is completed and open for public travel.

Being a piece or parcel of land to be used for highway purposes, said land being a strip 2 rods in width and leading from the road which goes by the grantor's property to property formerly of Reno Atwood, to the Top-of-th-hill, so called, to the boundary line of Roger and Alice Thompson as deeded to them by Albert S. and Sarah Thompson, dated August 19, 1963, and recorded in Book 34, Page 250 of the Bridgewater Land Records.

This strip hereby conveyed is part of the old highway which was discontinued by the town of Bridgewater on June 20, 1945, all as appears of record in the Bridgewater Land Records.

It is specifically understood and agreed that this deed is given for the sole purpose of maintaining a public highway over said land,

Said highway right-of-way shall be contained within the stone walls as now exist

or shall be 2 rods in width as above stated.

Any standing timber contained within such right-of-way may be cut but shall belong to the grantors and said right-of-way is subject to any building therein situated. Said road may be gated if agreed to by the grantors and Roger and Alice Thompson or their respective successors in title.

The easement herein granted shall terminate one rod southerly of the boundary line

between Shurtleff and Thompson.

The above described section of highway is indicated on a map dated January 27, 1970, and recorded in the Road Records of the Town of Bridgewater.

Dated at Bridgewater, County of Windsor, State of Vermont, this 27th day of January A.D. 1970.

> Arnold J. Sailer James A. Oldenburg George Heston Board of Selectmen

Town of Bridgewater, Vermont February 6, 1970

The above is a true copy of description of a section of highway completed and opened for public travel, recorded in Book II, Page 21 of Road Records of the Town of Bridgewater on the 6th day of February, 1970, at 3:30 PM.

Attest: Margarit Phelps

Town Clerk of Bridgewater, Vermont

end	ıΩ	2	ar